



PLANNING & ZONING COMMISSION WORKSHOP & MEETING THE CITY OF HARKER HEIGHTS WEDNESDAY, JUNE 24, 2020 – 5:30 P.M. VIA TELECONFERENCE

Notice is hereby given that, beginning at 5:30 P.M. on Wednesday, June 24, 2020, and continuing from day to day thereafter if necessary, the Planning and Zoning Commission (P&Z) of the City of Harker Heights, Texas, will conduct a telephonic workshop; then beginning at 6:30 P.M. on Wednesday, June 24, 2020 the P&Z will hold a telephonic meeting in order to contain the spread of COVID-19 in accordance with Governor Abbott's declaration of the COVID-19 public health threat and action to temporarily suspend certain provisions of the Texas Open Meetings Act issued on March 16, 2020. The subjects to be discussed are listed in the following agenda:

WORKSHOP AGENDA

- *I.* Convene Workshop at 5:30 P.M.
- *II.* Discuss code recommendations for a Mobile Food Vendor and Mobile Food Court Ordinance.
- III. Adjournment of Workshop

MEETING AGENDA

I. CALL TO ORDER – Convene Regular Meeting of the Planning and Zoning Commission and establish a quorum.

II. CONSENT AGENDA

- **1.** Approval of Minutes from the Regular Planning and Zoning Meeting held on May 27, 2020.
- *III.* Report on City Council results from June 9, 2020 meeting.
- *IV.* Recognition of Affidavits for Conflict of Interest.

V. PUBLIC COMMENTS:

1. At this time, comments will be taken from the audience on non-agenda related topics, for a length of time not to exceed three minutes per person. To address the Planning and Zoning Commission, please clearly state your name and address for the Planning & Development Administrative Assistant prior to making a comment. *No action may be taken by the Planning and Zoning Commission during Public Comments*.

VI. PUBLIC HEARINGS:

- 1. **Z20-10** Conduct a public hearing to discuss and consider recommending an ordinance to change the zoning designation from R-1 (One Family Dwelling District) to R-2 (Two Family Dwelling District) on property described as Wildewood Acres Amended (Lot 16A, Block 11), Block 11, Lot 16 and Lot 17, generally located at 931 and 933 Pinewood Drive, Harker Heights, Bell County, Texas.
- 2. Z20-11 Conduct a public hearing to discuss and consider recommending an ordinance to change the zoning designation from R-1 (One Family Dwelling District) to R1-R (Rural One Family Dwelling District) on property described as 5.63 acres, Lot 90 of Lakeside Hills Section Three, generally located at 11366 Orlan Drive, Harker Heights, Bell County, Texas.
- **3. Z20-12** Conduct a public hearing to discuss and consider recommending an ordinance to change the zoning designation from R-1 (One Family Dwelling District) to R-2 (Two Family Dwelling District) on property described as 9.10 acres out of the H.B. Littlefield Survey, Abstract 511, generally located within the 1700 block of Warriors Path, Harker Heights, Bell County, Texas.
- 4. Z20-13 Conduct a public hearing to discuss and consider recommending an ordinance to change the zoning designation from R-1 (One Family Dwelling District) to PD-B (Planned Development Business District) on property described as a 14.908 acre tract of land located in the J.M. Cross Survey, Abstract No. 179, generally located at 12025 E. Knights Way (E. FM 2410), Harker Heights, Bell County, Texas.

VII. NEW BUSINESS:

1. CP20-01 Discuss and consider a request by Rebecca Slentz for Concept Plan approval on property described as a 2.32 acre tract of land being part of the H.B. Littlefield Survey, Abstract No. 511, the land herein described being all of a called 0.31 acres parcel designated as Tract 1 and a 2.018 acre parcel designated as Tract 2, generally located near the intersection of Pueblo Trace and Pontotoc Trace, Harker Heights, Bell County, Texas.

VIII. **REPORTS FROM COMMISSIONERS**

IX. STAFF COMMENTS

X. ADJOURNMENT

I, the undersigned authority, do hereby certify that the above Notice of Meeting of the Planning and Zoning Commission of the City of Harker Heights, Texas, was posted at the Harker Heights Municipal Building, and the City of Harker Heights website which is readily accessible to the public at all times, by **10:00 A.M. on Friday, June 19, 2020.**

Tiffany Dake

Tiffany Dake Planning and Development Administrative Assistant The public may participate remotely in this meeting by dialing-in using:

United States: +1 (646) 749-3129 Access Code: 399-590-973

The public will be permitted to offer public comments telephonically as provided by the agenda. Written questions or comments may be submitted two hours before the meeting to the Planning and Development Department. When submitting your written questions or comments, you must include your Name and Address. Agenda packet and recording of the telephonic meeting will be posted on the City of Harker Heights website at <u>www.ci.harker-heights.tx.us</u>.



Minutes of the Teleconference Meeting of the Harker Heights Planning & Zoning Commission May 27, 2020

Present:

Larry Robison	Chairman
Robert Robinson III	Vice Chair
Noel Webster	Commissioner
Stephen Watford	Commissioner
Joshua McCann	Commissioner
Adam Parker	Commissioner
Mike Stegmeyer	Alternate Commissioner

Absent:

Rodney ShineCommissionerKay CareyCommissionerJan AndersonCommissionerNuala TaylorAlternate CommissionerDustin HallmarkAlternate CommissionerChristopher AlbusAlternate Commissioner

Staff:

Joseph Molis	Director of Planning &
	Development
Courtney Peres	Senior Planner
Mike Beard	Building Official
Tiffany Dake	Planning & Development
	Administrative Assistant

A quorum was established, and the teleconference meeting was called to order at 10:00 A. M.

<u>Agenda Item II: Approval of minutes from the April 29, 2020 regular P & Z meeting</u>. Commissioner Shine made the motion to approve the minutes and Commissioner Webster seconded the motion. **The motion passed unanimously (6-0)**.

Next was the report on City Council actions regarding recommendations resulting from the May 12, 2020 Planning & Zoning meeting.

The next item on the agenda was to recognize affidavits for Conflict-of-Interest. Mr. Molis stated that there were no conflicts of interest.

The next item was citizens to be heard. There was no one present who wished to speak.

Agenda Item VI Public Hearings:

Mr. Joseph Molis presented **Z20-08** Conduct a public hearing to discuss and consider recommending an ordinance to change the zoning designation from R-1 (One Family Dwelling District) to R1-R (Rural One Family Dwelling District) on property described as Tract 20, Lakeside Hills, Section Two, a subdivision in Bell County, according to the plat of record in Cabinet A, Slide 43-C, plat records of Bell County, Texas, containing 6.11 acres, generally located at 10518 Meadow Circle, Harker Heights, Bell County, Texas.

Mr. Molis explained the applicant's request to rezone the property to R1-R (Rural One Family Dwelling District) in order to build a large accessory structure and to possibly have animals (goats and chickens) on their property.

The applicant, Mr. Justin Carter, of 2524 Jackson Drive, Harker Heights, TX was present to speak about their request for their rezone case. Mr. Jackson stated they would like to build a residential house and have goats and chickens in the future. Mr. Carter mentioned the need for accessory structures for the animals and their care.

Chairman Robison then opened the public hearing and asked if there was anyone to speak in favor or against the agenda item. There was no one present to speak for or against the item.

A motion was made by Commissioner McCann to recommend an ordinance to change the zoning designation from R-1 (One Family Dwelling District) to R1-R (Rural One Family Dwelling District) on property described as Tract 20, Lakeside Hills, Section Two, a subdivision in Bell County, according to the plat of record in Cabinet A, Slide 43-C, plat records of Bell County, Texas, containing 6.11 acres, generally located at 10518 Meadow Circle, Harker Heights, Bell County, Texas. Commissioner Watford seconded the motion. **The motion passed unanimously (6-0)**.

Mr. Molis presented **Z20-09** Conduct a public hearing to discuss and consider recommending an ordinance to change the zoning designation from R-3 (Multi-Family Dwelling District) to R2-I (Two Family Infill Dwelling District) on property described as Lots One (1) through Five (5), Block Three (3), Kern Terrace Second Extension, Harker Heights, per plat of record in Cabinet A, Slide 225-A, Plat Records of Bell County, Texas, and 1.241 Acres out of the V.L. Evans Survey, Abstract 288, generally located southwest of the intersection of Jamie Road and North Mary Jo Drive, currently addressed as 200, 202, 204, 206, and 208 Jamie Road, and 200 Jan Circle, Harker Heights, Bell County, Texas.

Mr. Molis explained the applicant's request to rezone the property to R2-I (Two Family Infill Dwelling District) to build a duplex subdivision.

Vice Chairman Robinson asked if the owner was the same property owner of the property across the street and Mr. Molis state that he was not. Commissioner Webster asked if the subject property was in the flood plain and Mr. Molis stated that it was not.

The applicant, Mark Mayoras, of 709 Hays Street, Fayetteville, NC 28301 was present to speak about the rezone. Mr. Mayoras stated that the product will be of military standard construction and that he is the sole property owner for the proposed ten (10) lots. Mr. Mayoras stated that he wants to build better houses for the same price as other companies in area and make less money and provide better living conditions for active military soldiers.

Chairman Robison then opened the public hearing and asked if there was anyone to speak in favor or against the agenda item. There was no one present to speak for or against the item.

A motion was made by Commissioner Webster to consider recommending an ordinance to change the zoning designation from R-3 (Multi-Family Dwelling District) to R2-I (Two Family Infill Dwelling District) on property described as Lots One (1) through Five (5), Block Three (3), Kern Terrace Second Extension, Harker Heights, per plat of record in Cabinet A, Slide 225-A, Plat Records of Bell County, Texas, and 1.241 Acres out of the V.L. Evans Survey, Abstract 288, generally located southwest of the intersection of Jamie Road and North Mary Jo Drive, currently addressed as 200, 202, 204, 206, and 208 Jamie Road, and 200 Jan Circle, Harker Heights, Bell County, Texas. Commissioner Parker seconded the motion. **The motion passed unanimously (6-0).**

Mr. Molis presented agenda item VII, New Business; **P20-03** Discuss and consider Preliminary Plat approval for Freedom Park Subdivision on property described as Lots One (1) through Five (5), Block Three (3), Kern Terrace Second Extension, Harker Heights, per plat of record in Cabinet A, Slide 225-A, Plat Records of Bell County, Texas, and 1.241 Acres out of the V.L. Evans Survey, Abstract 288, generally located southwest of the intersection of Jamie Road and North Mary Jo Drive, currently addressed as 200, 202, 204, 206, and 208 Jamie Road, and 200 Jan Circle, Harker Heights, Bell County, Texas.

Mr. Molis explained that the applicant has submitted a preliminary plat of their property to subdivide the land into ten (10) lots to accommodate duplex development.

Vice Chairman Robinson asked if the previous trailers were on septic or city sewer. Mr. Molis said they were served by existing sewer lines. Chairman Robison asked if there will be signage for the fire lane and Mr. Molis said that there would be and that it is required by the state law and City of Harker Heights code. Commissioner Webster asked if phase one driveways will face and front onto North Mary Jo. Mr. Molis said this will

allow them to the first phase of duplexes and give them time to make the other necessary improvements for phase two.

The applicant, Mark Mayoras, of 709 Hays Street, Fayetteville, NC 28301 was present to answer any questions. Chairman Robison asked when they would begin construction. Mr. Mayors said he would like to start construction as soon as possible but no later than December 31, 2020.

Chairman Robison then opened the public hearing and asked if there was anyone to speak in favor or against the agenda item. There was no one present to speak for or against the item.

A motion was made by Secretary Parker to discuss and consider Preliminary Plat approval for Freedom Park Subdivision on property described as Lots One (1) through Five (5), Block Three (3), Kern Terrace Second Extension, Harker Heights, per plat of record in Cabinet A, Slide 225-A, Plat Records of Bell County, Texas, and 1.241 Acres out of the V.L. Evans Survey, Abstract 288, generally located southwest of the intersection of Jamie Road and North Mary Jo Drive, currently addressed as 200, 202, 204, 206, and 208 Jamie Road, and 200 Jan Circle, Harker Heights, Bell County, Texas. Vice Chairman Robinson seconded the motion. **The motion unanimously passed (6-0).**

Chairman Robison then adjourned the teleconference meeting of the Planning and Zoning Commission at 10:48 A.M.

Larry Robison, Chairman

DATE:

Adam Parker, Secretary

DATE:



PLANNING AND ZONING COMMISSION MEMORANDUM

Z20-10

AGENDA ITEM VI-1

FROM: THE OFFICE OF THE PLANNING AND DEVELOPMENT DIRECTOR DATE: JUNE 24, 2020

CONDUCT A PUBLIC HEARING TO DISCUSS AND CONSIDER RECOMMENDING AN ORDINANCE TO CHANGE ZONING DESIGNATION FROM R-1 (ONE FAMILY DWELLING DISTRICT) TO R-2 (TWO FAMILY DWELLING DISTRICT) ON PROPERTY DESCRIBED WILDEWOOD ACRES AMENDED (LOT 16A, BLOCK 11), BLOCK 11, LOT 16 AND LOT 17, GENERALLY LOCATED AT 931 AND 933 PINEWOOD DRIVE, HARKER HEIGHTS, BELL COUNTY, TEXAS

EXPLANATION:

The applicant is requesting a change from the current zoning of R-1 (One-Family Dwelling District) to R-2 (Two Family Dwelling District) on property addressed as 931 and 933 Pinewood Drive. The properties consist of approximately 7,800 square feet per lot. The request will enable the applicant to construct a two-story duplex on each of the properties. The subject property was platted to its current configuration in 1994 and therefore is permitted the specified setback and area requirements as outlined in the R-2 zoning district.

§155.023 (D) *Area regulations*. Lots in the Wildewood Subdivision, and <u>duplex lots platted</u> prior to November 8, 2006, shall have **six-feet-minimum side setbacks**, except when siding on a street such setback shall be a minimum of 15 feet. All other duplex lots shall have a minimum of ten-feet-wide side building setbacks, except when siding on a street such setback shall be a minimum of 15 feet.

§155.023 (E) *Intensity of Use* (2) **The minimum lot area shall be 7,800 square feet for lots in the Wildewood Subdivision and duplex lots platted prior to November 8, 2006**. All other duplex lots shall contain a minimum lot area of 8,400 square feet, and an average width of not less than 70 feet.

Surrounding Land Uses

Adjacent land uses include:

	Existing Land Use	Future Land Use	Zoning
			R-1(M)
North	Vacant	Medium Density Residential	(One Family Manufactured Home
			Dwelling District)
South	Manufactured Home	Madium Dansity Pasidantial	R-1
South	South Manufactured Home	Medium Density Residential	(One Family Dwelling District)
East	Manufactured Home	Medium Density Residential	R-1(M)
West	Duploy	Madium Dansity Residential	R-2
vv est	Duplex	Medium Density Residential	(Two Family Dwelling District)

Per the 2007 Comprehensive Plan the applicant's property is located in an area designated as Medium Density Residential (MDR). This area is designated as an acceptable replacement for aging manufactured housing or for new development. A survey of the area identified most of the properties to consist of duplexes, manufactured homes, or vacant lots. Staff therefore believes the proposed rezoning with its intended use will not likely have any adverse impact on the neighborhood and would be consistent with the 2007 City of Harker Heights Comprehensive Plan.

Flood Damage Prevention:

Portions of the development area are within the Base Floodplain and Floodway defined as areas subject to inundation by the 1-percent-annual-change flood event (see attached FEMA Flood Map).

Notices:

Staff sent out thirty-six (36) notices to property owners within the 400-foot notification area. There was one (1) response received in favor of the request, and one (1) response received in opposition of the request.

RECOMMENDATION:

Staff recommends approval of an ordinance to change the zoning designation from R-1 (One Family Dwelling District) to R-2 (Two Family Dwelling District) on property described Wildewood Acres Amended (Lot 16A, Block 11), Block 11, Lot 16 and Lot 17, generally located at 931 and 933 Pinewood Drive, Harker Heights, Bell County, Texas, based on the following:

- 1. The proposed use and rezoning is compatible with existing uses in the neighborhood.
- 2. The proposed use and rezoning would not likely have any adverse impact on adjoining uses and zoning districts.

ACTION BY PLANNING AND ZONING COMMISSION:

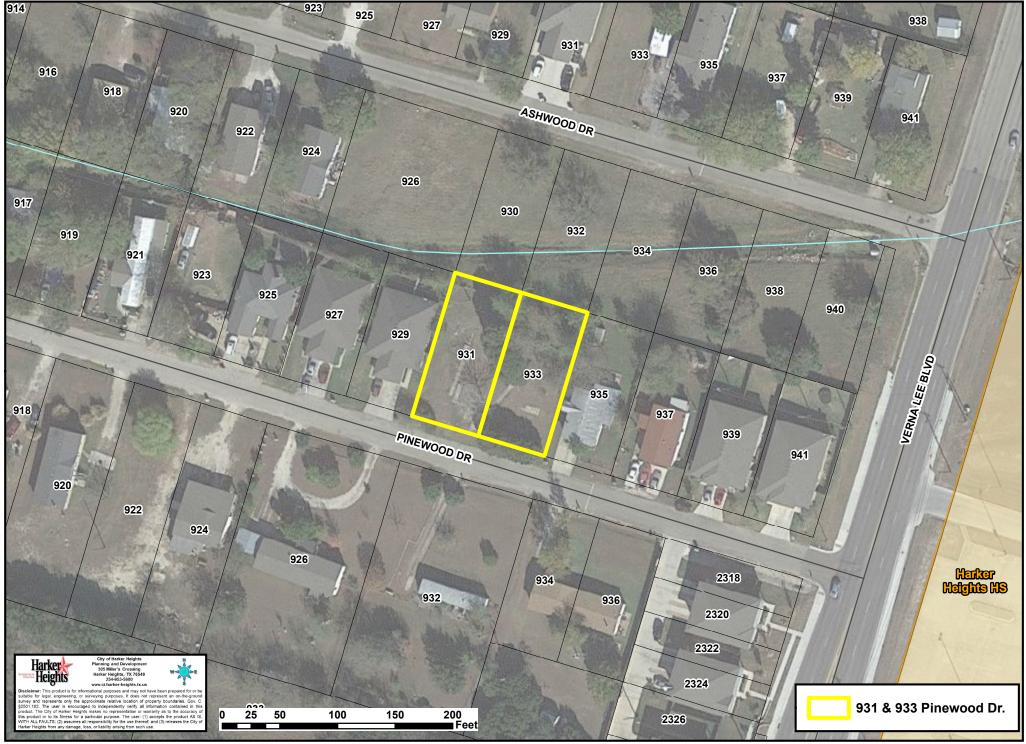
- 1. Motion to recommend approval/disapproval of an ordinance to change the zoning designation R-1 (One Family Dwelling District) to R-2 (Two Family Dwelling District) on property described Wildewood Acres Amended (Lot 16A, Block 11), Block 11, Lot 16 and Lot 17, generally located at 931 and 933 Pinewood Drive, Harker Heights, Bell County, Texas, based on staff's recommendation and findings.
- 2. Any other action deemed necessary.

ATTACHMENTS:

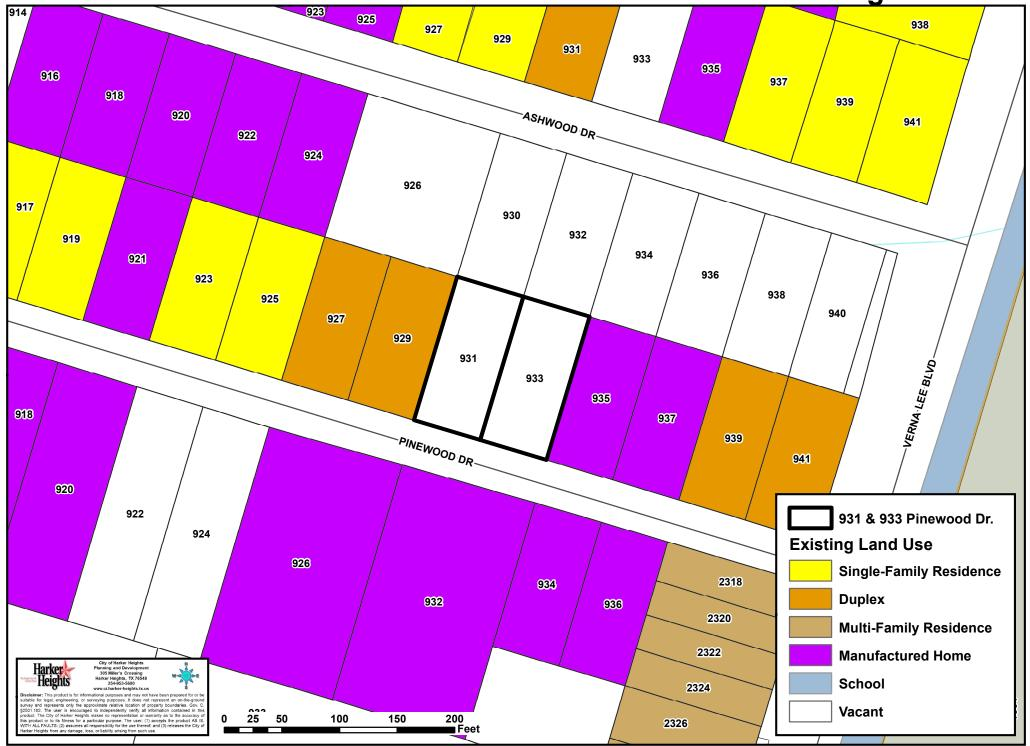
- 1. Application
- 2. Location Map
- 3. Existing Land Use Map
- 4. Zoning Map
- 5. Future Land Use Map
- 6. FEMA Flood Map
- 7. Notification Area Map
- 8. Citizen Responses

A			
Harker	Rezon	ing Request	Application
The Bright Star Of Heights	*Requ	irements - MUST BE COMPLETE OR	WILL NOT BE ACCEPTED*
Ticigito	This application must be con	mpleted and returned to the Planni Harker Heights, Texas along wit	ng and Development Department of the City of
City of Harker Heights Planning & Development 305 Millers Crossing Harker Heights, TX 76548 Phone: (254) 953-5647	1. Pre-Application Meeting So 2. Payment of \$200.00 to the	cheduled	in the following.
Property Owner(s) Name:	John & Enk	La Cole Date	5-25-2020
Address: 1493	Viagara 1	Heights	
City/State/Zip: Belt		-	
Phone:		E-mail:	í í
Legal Description of Prope			
Location of Property (Address	if available): 931 + 1		od, Harker Heights
Lot: 16+17	Block: \ \	Subdivision: Wil	Idivood Acres
Acres: 254	Property ID: 931-135	5346 Survey:	
	recorded subdivision please su changed	ıbmit a copy of a current survey sh d, and/or legal field notes.	nowing the property's proposed to be
Proposed Use: 2 Str	org duplex		
Current Zoning Classificatio	DI.	Proposed Zonin	g: <u>R-2</u>
		ty lot Proposed Land	Use: 2 story duplex
Applicant's Representative			
	Self LEnka	(ole)	
Phone:		E-Mail:	
, being the undersigned appli a part of the application in acc	icant of the property herein de cordance with the provisions o and correct to the best of my kr	escribed, herby make application of the City of Harker Heights Ordi	n for approval of plans submitted and made inances, and hereby certify that the
l, being the undersigned appli proposal, orN	icant, understand that failure t	to appear to represent a request will represent the	shall be deemed a request to withdraw the owner.
Enka Cole	,	Er	KeCh
Printed Name of Property Ow	vner	Signature of I	Property Owner
27 2020 46		2	fa .
Printed Name of Representat	iveninnsla		Representative
Date Submitted: 5/27/	20 STAFF ONL	Y DO NOT FILL OUT BELOW	Receipt #: 01581001
Received By: Date	Pr	e-Application Meeting	Case #: 7.20-10
		Revised: 2/28/18	

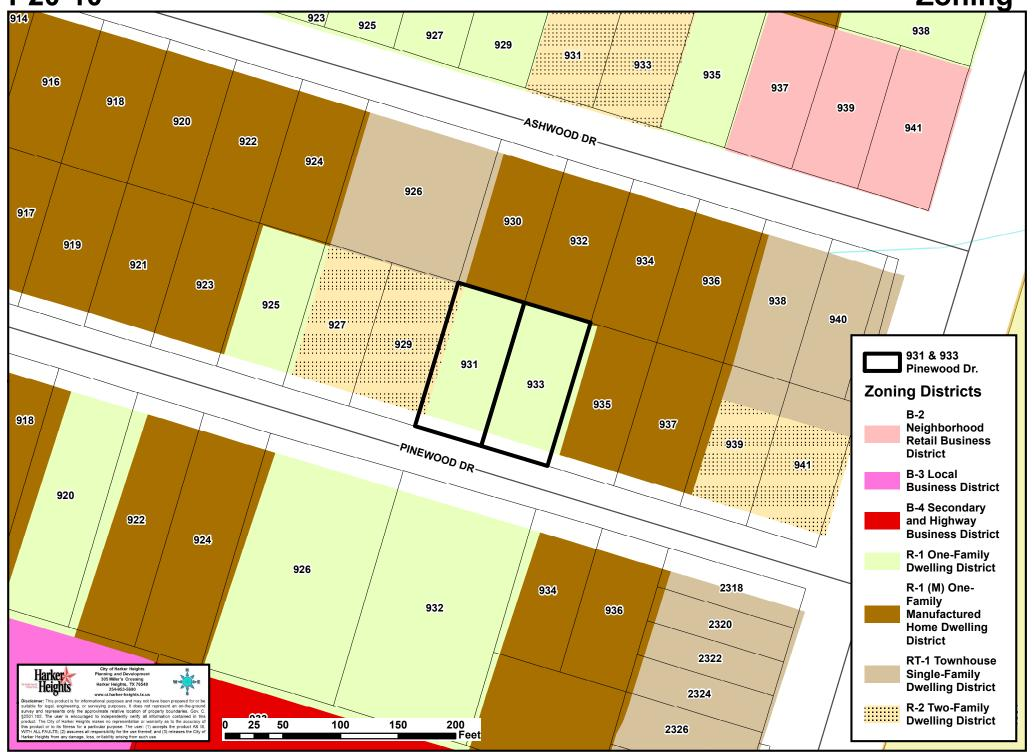
Location



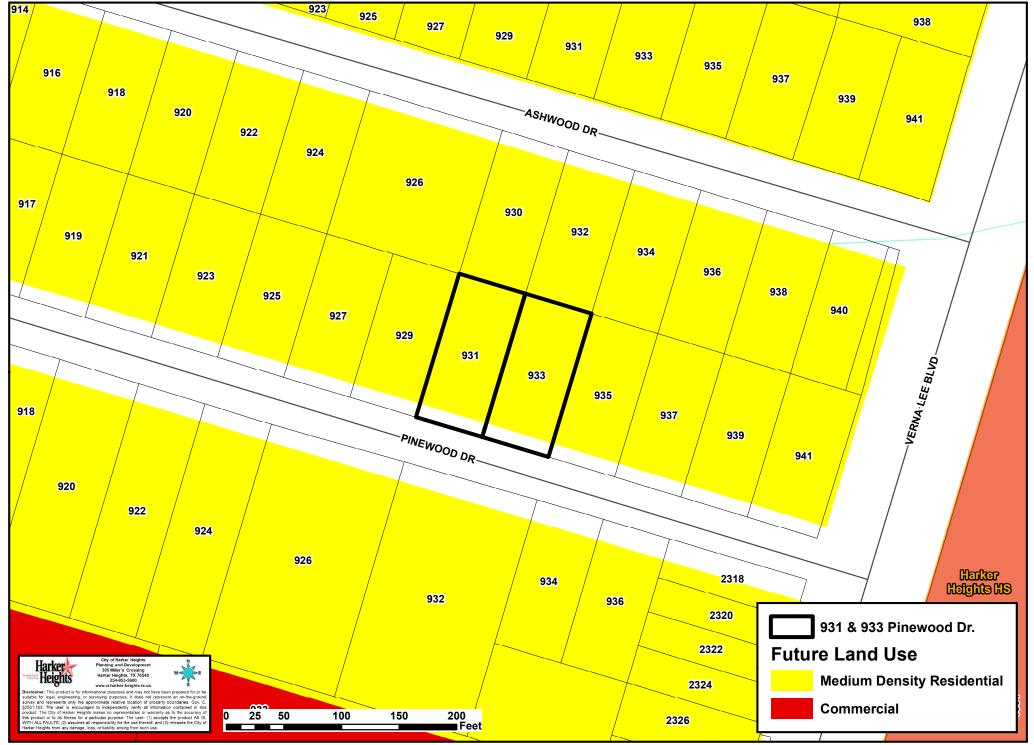
Existing Land Use



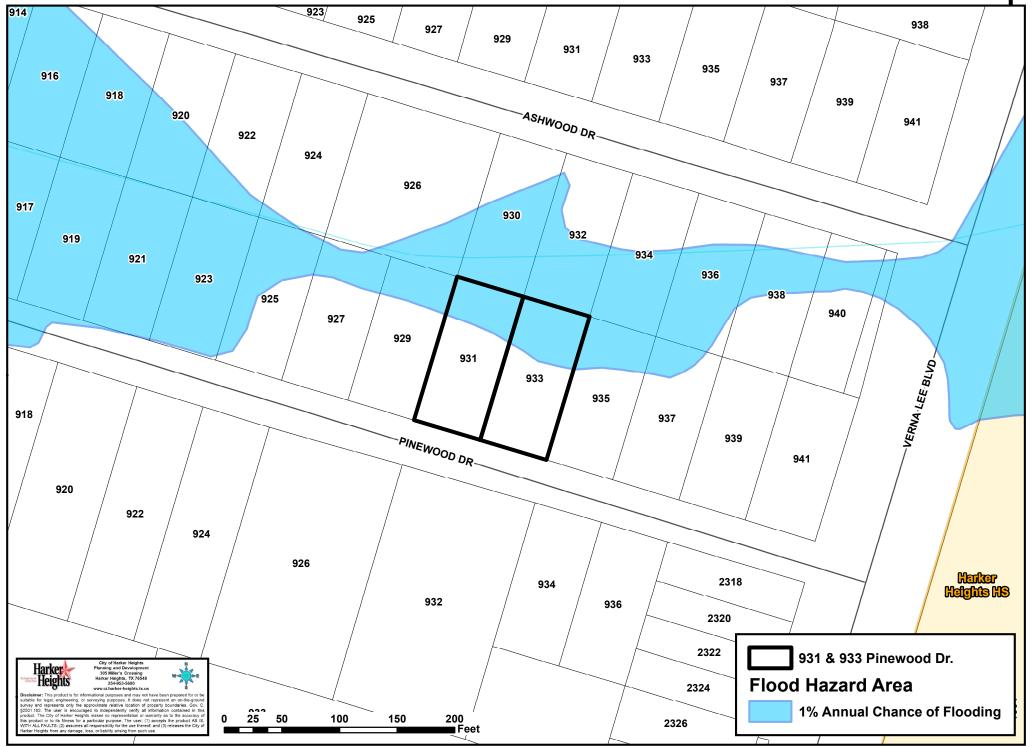
Zoning



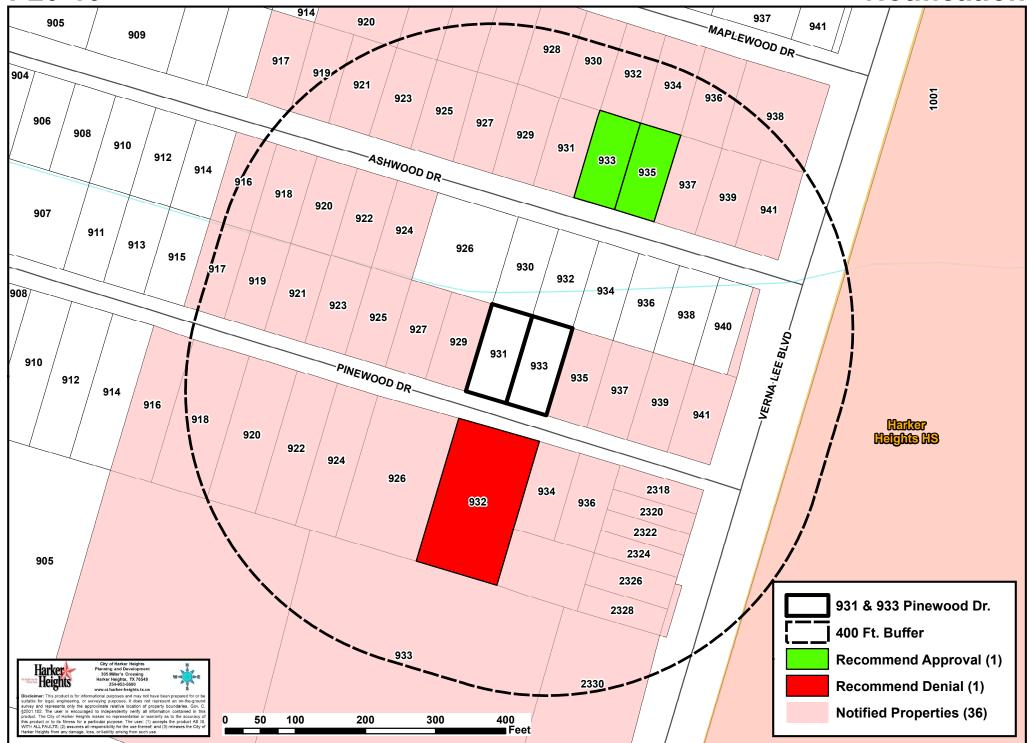
Future Land Use



FEMA Flood Map



Notification





PLANNING AND ZONING COMMISSION MEMORANDUM

Z20-11

AGENDA ITEM VI-2

FROM: THE OFFICE OF THE DIRECTOR OF PLANNING AND DEVELOPMENT DATE: JUNE 24, 2020

CONDUCT A PUBLIC HEARING TO DISCUSS AND CONSIDER RECOMMENDING AN ORDINANCE TO CHANGE THE ZONING DESIGNATION FROM R-1 (ONE FAMILY DWELLING DISTRICT) TO R1-R (RURAL ONE FAMILY DWELLING DISTRICT) ON PROPERTY DESCRIBED AS 5.63 ACRES, LOT 90 OF LAKESIDE HILLS SECTION THREE, GENERALLY LOCATED AT 11366 ORLAN DRIVE, HARKER HEIGHTS, BELL COUNTY, TEXAS.

BACKGROUND:

The applicant is requesting a change from the current zoning of R-1 (One-Family Dwelling District) to R1-R (One-Family Rural Dwelling District) on property located at 11366 Orlan Drive. The property consists of approximately 5.63 acres of vacant land. The request will enable the applicant to build a primary residence along with accessory buildings and keep horses on the property with their necessary enclosures. As outlined within the R1-R zoning district, the following requirements must be met:

<u>§155.021 (3) (a) (1-3)</u>

- 1. The number of accessory buildings shall not exceed one per acre;
- 2. Accessory buildings shall be no greater than 5,000 square feet in size;
- 3. The maximum aggregate square footage of all accessory buildings shall not exceed 1,000 square feet per acre and not to exceed a total of 10,000 square feet on any one tract

Surrounding Land Uses

Adjacent land uses include:

	Existing Land Use	Future Land Use	Zoning
North	Vacant	Single Family	R-1 (One Family Dwelling District)
South	Single Family/Vacant	Single Family	R1-R (Rural One Family Dwelling District)
East	USACOE/Extraterritorial Jurisdiction	USACOE/Extraterritorial Jurisdiction	USACOE/Extraterritorial Jurisdiction
West	Single Family	Single Family	R-1

The applicant's property is located in an area designated as Single Family Residential. The proposed use of the property will not affect the property's use for a single-family residence. The proposed rezoning will not alter the character of the established single-family subdivision. A survey of the area identified most of the properties in the neighborhood are comprised of large lots and a property to the south along Orlan Drive recently obtained R1-R zoning designation in 2020. Staff therefore believes the proposed rezoning with its intended use will not likely have any adverse impact on the neighborhood and would be consistent with the 2007 City of Harker Heights Comprehensive Plan.

Flood Damage Prevention:

No portion of this property lies within the 100 year or 500-year flood hazard areas.

Notices:

Staff sent out six (6) notices to property owners within the 400-foot notification area. One (1) response was received in favor of the request, and zero (0) responses were received in opposition of the request.

RECOMMENDATION:

Staff recommends approval of an ordinance to change zoning designation from R-1 (One Family Dwelling District) to R1-R (Rural One Family Dwelling District) on property described as 5.63 acres, Lot 90 of Lakeside Hills Section Three, generally located at 11366 Orlan Drive, Harker Heights, Bell County, Texas, based on the following;

- 1. The rezoning request is consistent with the Future Land Use Plan.
- 2. The proposed use would not likely have any adverse impacts on adjoining uses.

ACTION BY THE PLANNING AND ZONING COMMISSION:

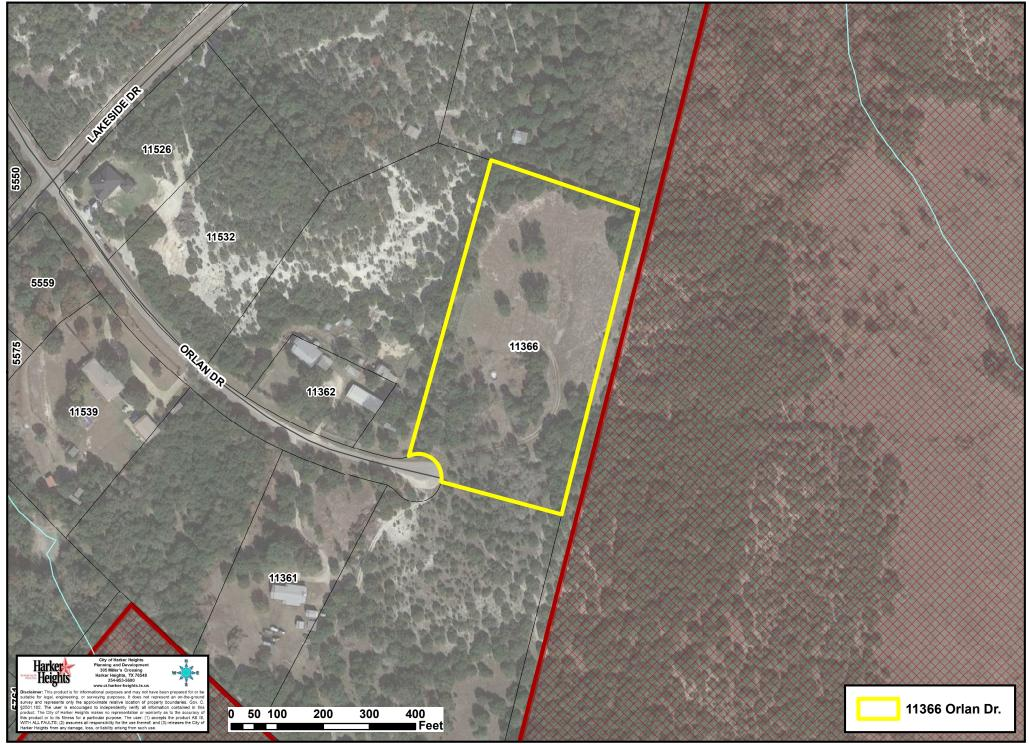
- 1. Motion to recommend approval/disapproval of an ordinance to change zoning designation from R-1 (One Family Dwelling District) to R1-R (Rural One Family Dwelling District) on property described as 5.63 acres, Lot 90 of Lakeside Hills Section Three, generally located at 11366 Orlan Drive, Harker Heights, Bell County, Texas, based on staff's recommendation and findings.
- 2. Any other action deemed necessary.

ATTACHMENTS:

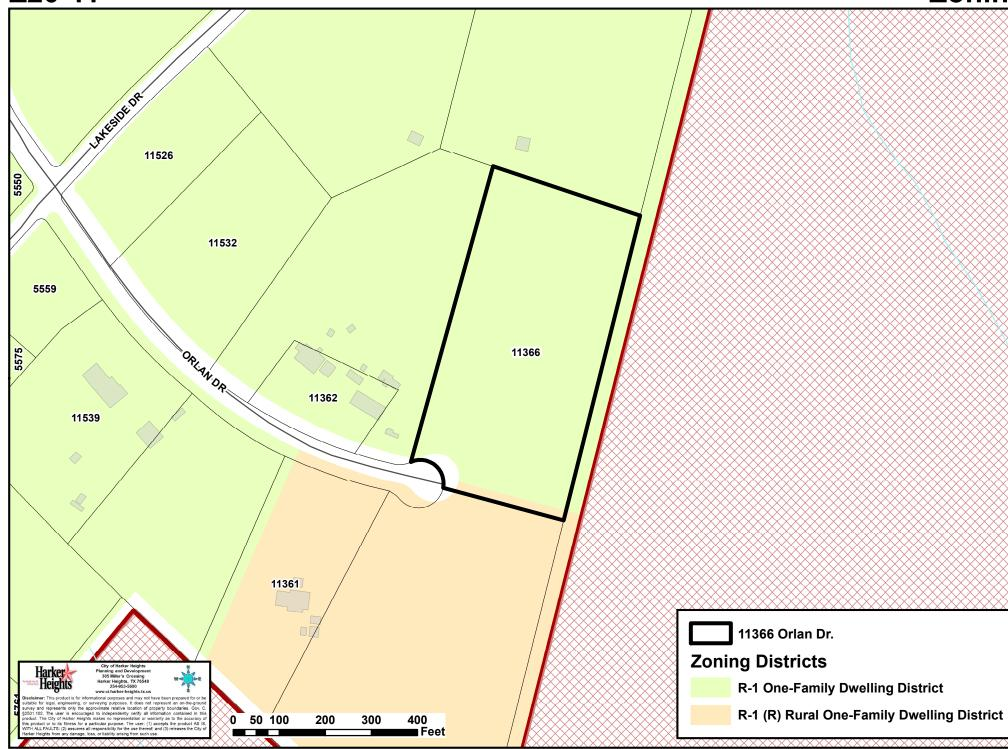
- 1. Application
- 2. Location Map
- 3. Zoning Map
- 4. Existing Land Use Map
- 5. Future Land Use Map
- 6. Notification Area Map
- 7. Citizen Responses

he Bright Star Of Hoiohts	*Requir	rements - MUST BE COMPLETE OR WILL NOT BE ACCEPTED*		
Theights	This application must be com	pleted and returned to the Planning and Development Department of the City o		
City of Harker Heights	Harker Heights, Texas along with the following: 1. Pre-Application Meeting Scheduled			
Planning & Development 805 Millers Crossing	2. Payment of \$200.00 to the C	2. Payment of \$200.00 to the City of Harker Heights		
larker Heights, TX 76548				
Phone: (254) 953-5647				
Property Owner(s) Name:	Kyle E. Cheadle	Date: 05-27-2020		
Address: 2530 Comanche C	Gap Rd.			
City/State/Zip:	ghts, TX 76548			
Phone:		E-mail:		
egal Description of Prope	erty:			
ocation of Property (Addres	ss if available): Orlan Dr., Harker H	leights, TX 76548		
ot: Tract 90	Block: Section 3	Subdivision: Lakeside Hills		
	Property ID: 111607	Comment N/A		
For properties not in Proposed Use:	n a recorded subdivision please sub changed, w/ accessory buildings and fencir			
For properties not in Proposed Use:	n a recorded subdivision please sub changed, w/ accessory buildings and fencir	mit a copy of a current survey showing the property's proposed to be and/or legal field notes. ng for horses Proposed Zoning: R1-R		
For properties not in Proposed Use: Residence	n a recorded subdivision please sub changed, w/ accessory buildings and fencir	mit a copy of a current survey showing the property's proposed to be and/or legal field notes. ng for horses		
For properties not in Proposed Use: Residence of Current Zoning Classificati Current Land Use: Vacant	n a recorded subdivision please sub changed, w/ accessory buildings and fencir	mit a copy of a current survey showing the property's proposed to be and/or legal field notes. ng for horses Proposed Zoning: R1-R		
For properties not in Proposed Use: Residence of Current Zoning Classificati Current Land Use: Vacant Applicant's Representativ	n a recorded subdivision please sub changed, w/ accessory buildings and fencir ion: R1 re (if applicable):	mit a copy of a current survey showing the property's proposed to be and/or legal field notes. ng for horses Proposed Zoning: R1-R		
For properties not in Proposed Use: Residence Current Zoning Classificati Current Land Use: Vacant Applicant's Representative	n a recorded subdivision please sub changed, w/ accessory buildings and fencir ion: R1 re (if applicable):	mit a copy of a current survey showing the property's proposed to be and/or legal field notes. ng for horses Proposed Zoning: R1-R Proposed Land Use: Single Family Residential		
For properties not in Proposed Use: Residence Current Zoning Classificati Current Land Use: Vacant Applicant's Representative Phone: , being the undersigned app	n a recorded subdivision please sub changed, w/ accessory buildings and fencir ion: R1 re (if applicable):	mit a copy of a current survey showing the property's proposed to be and/or legal field notes. Ing for horses Proposed Zoning: R1-R Proposed Land Use: Single Family Residential E-Mail: Single Family Residential		
For properties not in Proposed Use: Residence Current Zoning Classificati Current Land Use: Vacant Applicant's Representative Phone: being the undersigned app a part of the application in ac nformation provided is true being the undersigned app	n a recorded subdivision please sub changed, w/ accessory buildings and fencir ion: R1 /e (if applicable): e:	mit a copy of a current survey showing the property's proposed to be and/or legal field notes. Ing for horses Proposed Zoning: R1-R Proposed Land Use: Single Family Residential E-Mail:		
For properties not in Proposed Use: Residence of Current Zoning Classificati Current Land Use: Vacant Applicant's Representative Phone: being the undersigned application in aconformation provided is true being the undersigned application provided is true being the undersigned application in aconformation provided is true being the undersigned application in aconformation provided is true being the undersigned application in aconformation provided is true being the undersigned application in aconformation provided is true being the undersigned application in aconformation provided is true being the undersigned application in aconformation provided is true being the undersigned application in aconformation provided is true being the undersigned application in aconformation provided is true being the undersigned application in aconformation provided is true being the undersigned application in aconformation provided is true being the undersigned application in aconformation provided is true being the undersigned application in aconformation provided is true being the undersigned application in aconformation provided is true being the undersigned application in aconformation provided is true being the undersigned application in aconformation provided is true being the undersigned application in aconformation provided is true being the undersigned application in aconformation provided is true being the undersigned application in aconformation provided is true being the undersigned application in aconformation provided is true being the undersigned provided provid	n a recorded subdivision please sub changed, w/ accessory buildings and fencir ion: R1 re (if applicable): e: plicant of the property herein desc ccordance with the provisions of the and correct to the best of my known plicant, understand that failure to	mit a copy of a current survey showing the property's proposed to be and/or legal field notes. Ing for horses Proposed Zoning: R1-R Proposed Land Use: Single Family Residential E-Mail:		
For properties not in Proposed Use: Residence of Current Zoning Classificati Current Land Use: Vacant Applicant's Representative Applicant's Representative Phone: being the undersigned application in aconformation provided is true being the undersigned application in aconformation provided is true being the undersigned application in aconformation provided is true being the undersigned application in aconformation provided is true being the undersigned application in aconformation provided is true being the undersigned application in aconformation provided is true being the undersigned application in aconformation provided is true being the undersigned application in aconformation provided is true being the undersigned application in aconformation provided is true being the undersigned application in aconformation provided is true being the undersigned application in aconformation provided is true being the undersigned application in aconformation provided is true being the undersigned application	n a recorded subdivision please sub changed, w/ accessory buildings and fencir ion: R1 ve (if applicable): e:	mit a copy of a current survey showing the property's proposed to be and/or legal field notes. Ing for horses Proposed Zoning: R1-R Proposed Land Use: Single Family Residential E-Mail:		
For properties not in Proposed Use: Residence of Current Zoning Classificati Current Land Use: Vacant Opplicant's Representative Phone: Deing the undersigned app part of the application in action formation provided is true being the undersigned app part of the application in action formation provided is true being the undersigned app proposal, or	n a recorded subdivision please sub changed, w/ accessory buildings and fencir ion: R1 ve (if applicable): e:	mit a copy of a current survey showing the property's proposed to be and/or legal field notes. Ing for horses Proposed Zoning: R1-R Proposed Land Use: Single Family Residential E-Mail:		
For properties not in Proposed Use: Residence Current Zoning Classificati Current Land Use: Vacant Applicant's Representative Phone: being the undersigned app a part of the application in ac nformation provided is true being the undersigned app	a recorded subdivision please sub changed, w/ accessory buildings and fencir ion: R1	mit a copy of a current survey showing the property's proposed to be and/or legal field notes. Ing for horses Proposed Zoning: R1-R Proposed Land Use: Single Family Residential E-Mail:		

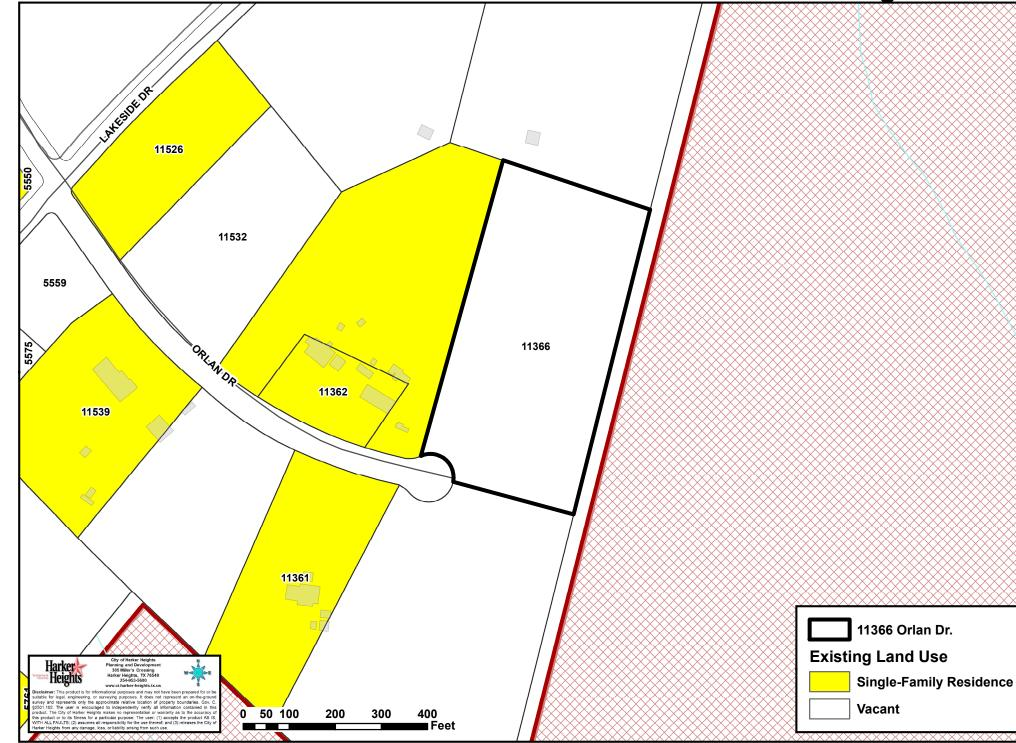
Location



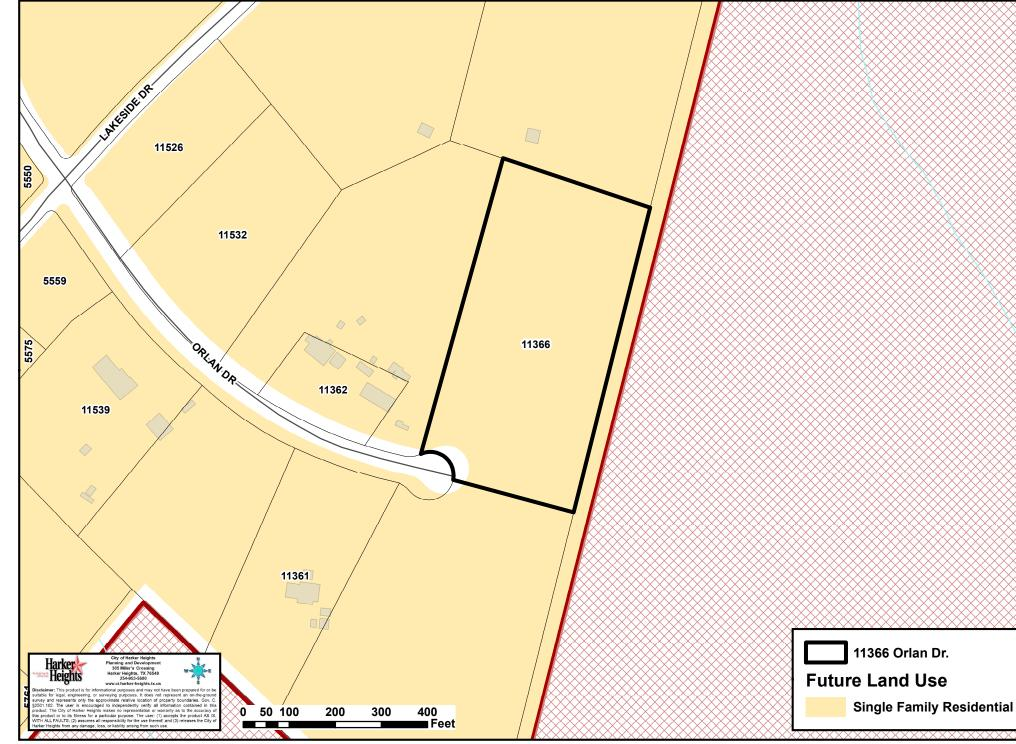




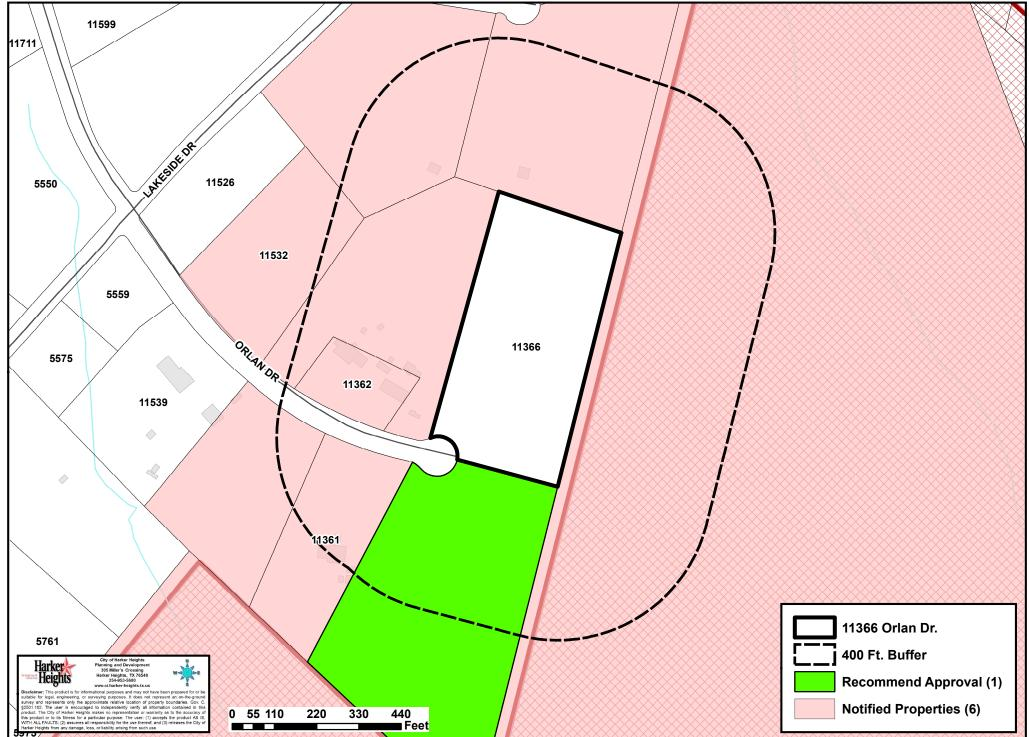
Existing Land Use



Future Land Use



Notification



TO:	City of Harker Heights
	Planning & Development Department

FROM:

Roy DeBolt

(Address of Your Property that Could

Be Impacted by this Request)

RE: An application has been made to consider a rezoning request from R-1 (One Family Dwelling District) to R1-R (Rural One Family Dwelling District) on property described as 5.63 acres, Lot 90 of Lakeside Hills Section Three, generally located at 11366 Orlan Drive, Harker Heights, Bell County, Texas (see attached notification map).

☑ I RECOMMEND APPROVAL OF THE REQUEST

□ I RECOMMEND DENIAL OF THE REQUEST

Comments:

1	مى	0	th	es	3.02	- tract	- that	Share	esa	pro	perty	line	
a	nd	+1	ne	cu	1-de	-sac	with	11366	Orlan	1 (altho	ugh	
m	4 1	130	65	is	not	noted	on th	e may	p).		_	·	-

I support this application for rezoning from R-1 to RI-R.

If you desire follow-up regarding this case please provide the best means to contact you (phone, e-mail etc.) below.

Roy De Bolt Printed Name

6/15/2020

Signature

Received

JUN 15 2020

Planning & Development

Z20-11

Date

Harker Heights Planning & Development

June 10, 2020



PLANNING AND ZONING COMMISSION MEMORANDUM

Z20-12

AGENDA ITEM VI-3

FROM: THE OFFICE OF THE DIRECTOR OF PLANNING & DEVELOPMENT DATE: JUNE 24, 2020

CONDUCT A PUBLIC HEARING TO DISCUSS AND CONSIDER RECOMMENDING AN ORDINANCE TO CHANGE ZONING DESIGNATION FROM R-1 (ONE FAMILY DWELLING DISTRICT) TO R-2 (TWO FAMILY DWELLING DISTRICT) ON PROPERTY DESCRIBED AS 9.10 ACRES OUT OF THE H.B. LITTLEFIELD SURVEY, ABSTRACT 511, GENERALLY LOCATED WITHIN THE 1700 BLOCK OF WARRIORS PATH, HARKER HEIGHTS, BELL COUNTY, TEXAS.

EXPLANATION:

The applicant is requesting a change from the current zoning of R-1 (One-Family Dwelling District) to R-2 (Two Family Dwelling District) on approximately 9.10 acres located north of the intersection of Warriors Path and Pontotoc Trace. This request is to enable the construction of a two-family (duplex) development in the future.

Surrounding Land Uses

Aujacent faild uses include.				
	Existing Land Use Future Land Use		Zoning	
North	KISD Middle School No. 14	None	R-1 (One Family	
TIOT	KISD Wildele School No. 14	None	Dwelling District)	
South	Duplex, Manufactured Home,	Medium Density/High Density	R-2, R-MH, R-3	
South	Single Family, & Vacant	Residential	K-2, K-10111, K-3	
East	Vacant	Single Family Residential	R-1	
West	Vacant	Medium Density Residential	R-2	

Adjacent land uses include:

The applicant's property is in an area without a land use designation per the 2007 Comprehensive Plan. The proposed designation for two-family dwellings is considered an acceptable replacement for aging manufactured housing or for new development within area designated as Medium Density Residential which surrounds a majority of the subject property to the west and south boundaries. The proposed rezoning from R-1 to R-2 will allow for the construction of duplexes and therefore, the proposed rezoning and intended use would be consistent with development of the area. Staff has not identified any critical issues with the potential use that would negatively affect the health, safety or general welfare of the City

Flood Damage Prevention:

No portion of this property lies within the 100 year or 500-year flood hazard areas.

Notices:

Staff sent out thirty-eight (38) notices to property owners within the 400-foot notification area. There was one (1) response received in favor of the request, and zero (0) responses received in opposition of the request.

RECOMMENDATION:

Staff recommends approval of an ordinance to change the zoning designation from R-1 (One Family Dwelling District) to R-2 (Two Family Dwelling District) on property described as 9.10 acres out of the H.B. Littlefield Survey, Abstract 511, generally located within the 1700 block of Warriors Path, Harker Heights, Bell County, Texas, based on the following:

- 1. The proposed use and rezoning is compatible with existing uses in the area.
- 2. The proposed use and rezoning would not likely have any adverse impact on adjoining uses and zoning districts.

ACTION BY THE PLANNING AND ZONING COMMISSION:

- 1. Motion to recommend approval/disapproval an ordinance to change the zoning designation from R-1 (One Family Dwelling District) to R-2 (Two Family Dwelling District) on property described as 9.10 acres out of the H.B. Littlefield Survey, Abstract 511, generally located within the 1700 block of Warriors Path, Harker Heights, Bell County, Texas, based on staff's recommendation and findings.
- 2. Any other action deemed necessary.

ATTACHMENTS:

- 1. Application
- 2. Location Map
- 3. Existing Land Use Map
- 4. Zoning Map
- 5. Future Land Use Map
- 6. Notification Area Map
- 7. Citizen Responses

	T 1
	larker
he Bright Star Of Central Texas	Heights

City of Harker Heights

305 Millers Crossing Harker Heights, TX 76548

Planning & Development

Rezoning Request Application

Requirements - MUST BE COMPLETE OR WILL NOT BE ACCEPTED

This application must be completed and returned to the Planning and Development Department of the City of Harker Heights, Texas along with the following:

1. Pre-Application Meeting Scheduled

2. Payment of \$200.00 to the City of Harker Heights

Phone: (254) 953-5647
Property Owner(s) Name: Robert Dow Suttow Trustee Date: 5/26/20
Address: 1408 Warriors Path
City/State/Zip: Harker Heights, TX 76548
Phone: E-mail:
Legal Description of Property:
Location of Property (Address if available): 10.395 Acres South of Nolaw Middle Sch
Lot: Block: Subdivision:
Acres: 10.395 Property ID: 459646 Survey: HBLittefield
For properties not in a recorded subdivision please submit a copy of a current survey showing the property's proposed to be changed, and/or legal field notes.
Proposed Use: <u>multi-family development</u>
Current Zoning Classification: <u>R-1Ag</u> Proposed Zoning: <u>K-2</u>
Current Land Use: Ag Proposed Land Use: duplot development
Applicant's Representative (if applicable):
Applicant's Representative: Jyone Comer
Phone: E-Mail:
I, being the undersigned applicant of the property herein described, herby make application for approval of plans submitted and made a part of the application in accordance with the provisions of the City of Harker Heights Ordinances, and hereby certify that the information provided is true and correct to the best of my knowledge and belief.

I, being the undersigned applicant, understand that failure to appear to represent a request shall be deemed a request to withdraw the proposal, or ______Terome Comer will represent the owner.

low Sutton Iruster

Printed Name of Property Owner

erome amer

Printed Name of Representative

Plann Date Submitted: **Received By:**

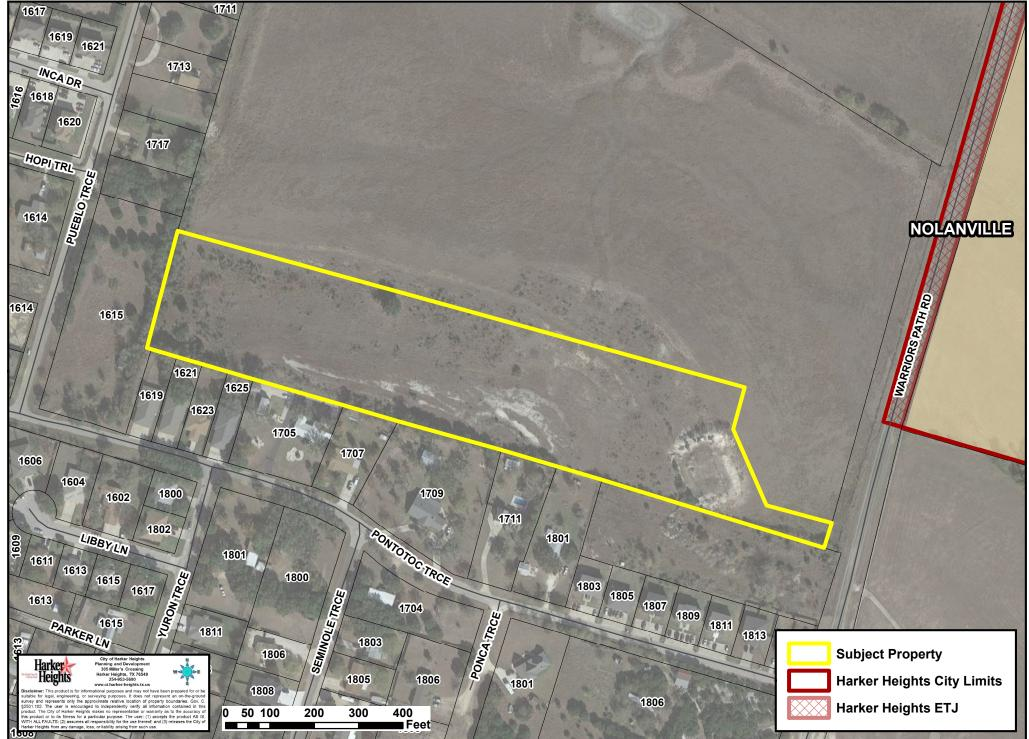
Signature of Property Owner

Signature of Representative STAFF ONLY -- DO NOT FILL OUT BELOW Pre-Application Meeting

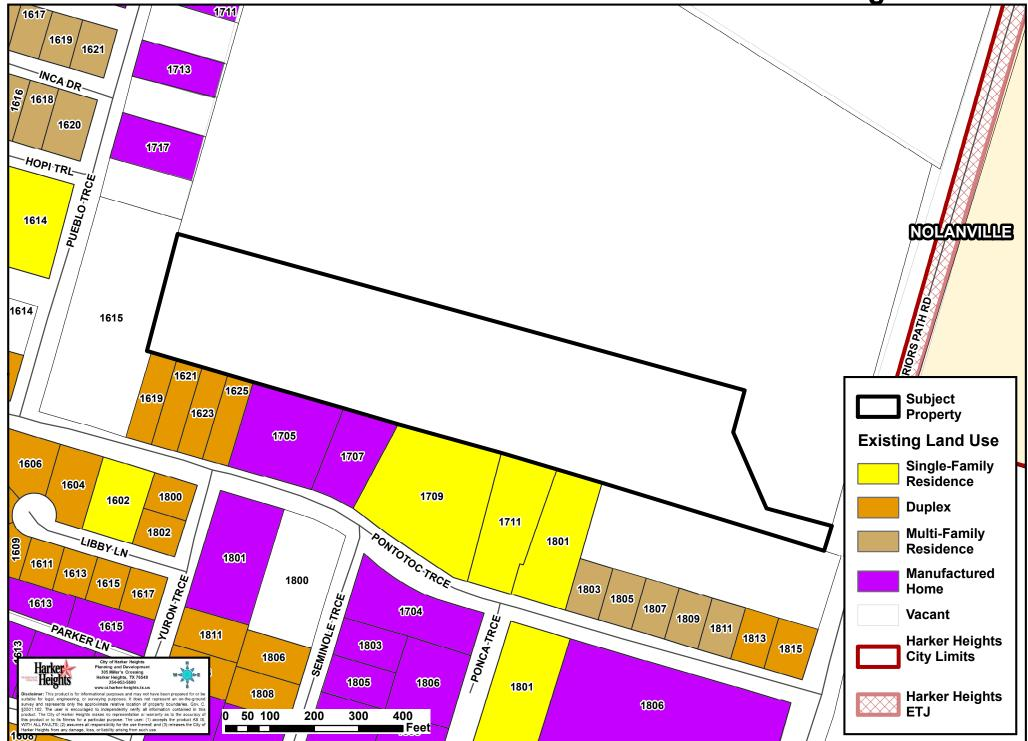
Receipt #: 015810 Case #: 2

Revised: 2/28/18

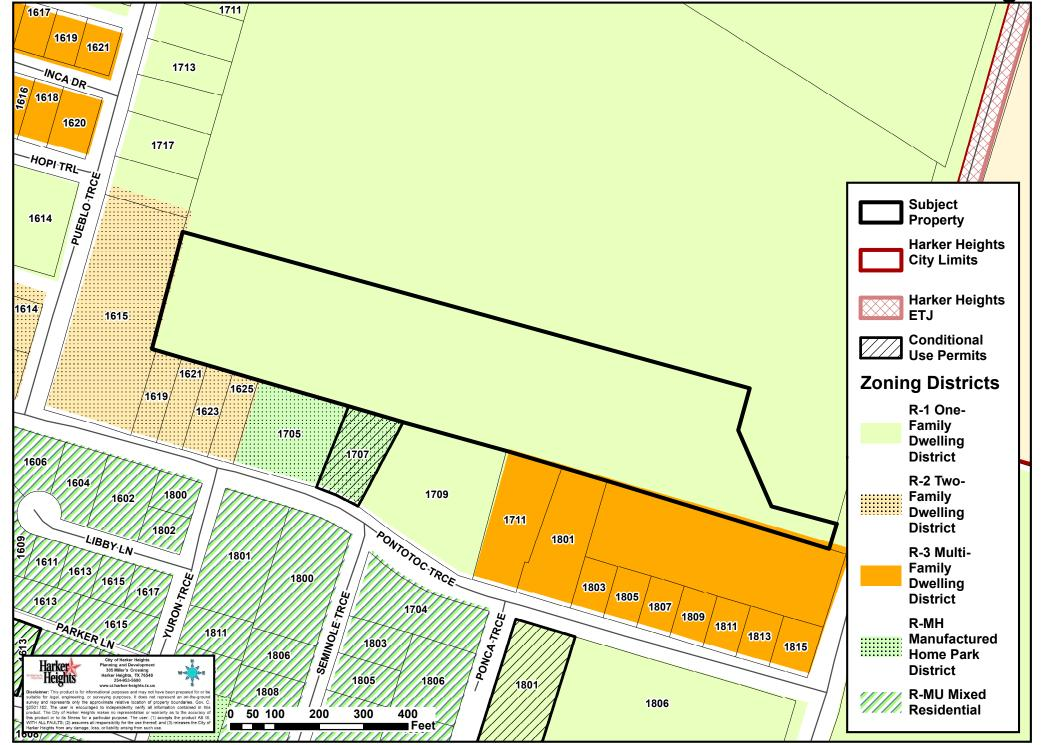
Location



Existing Land Use

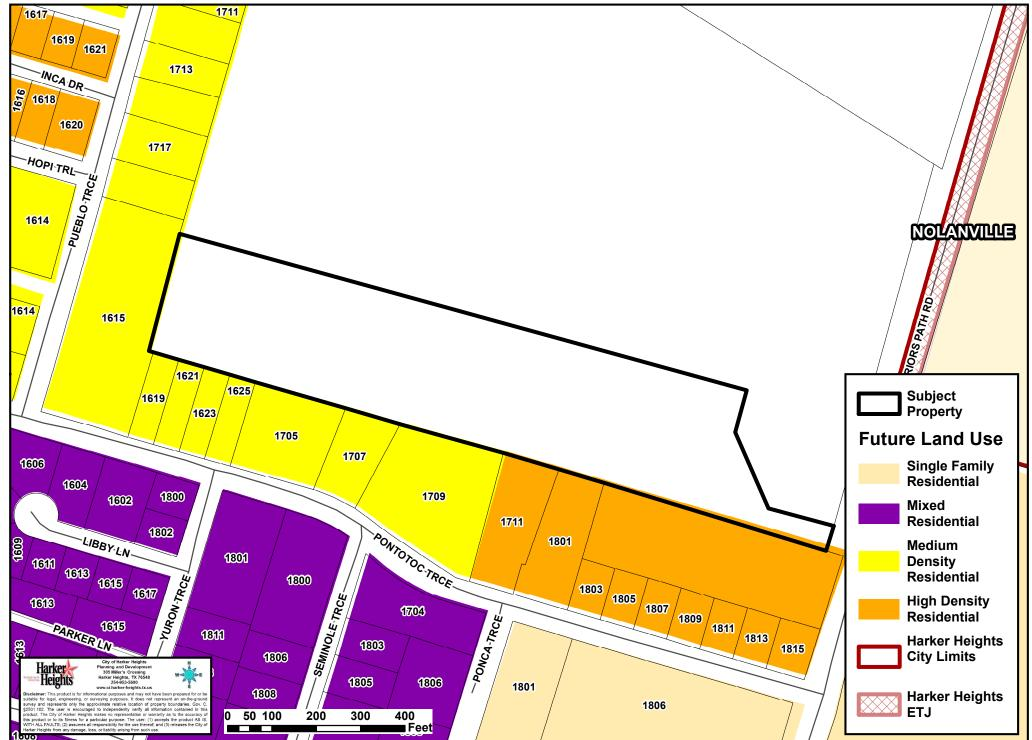


Zoning

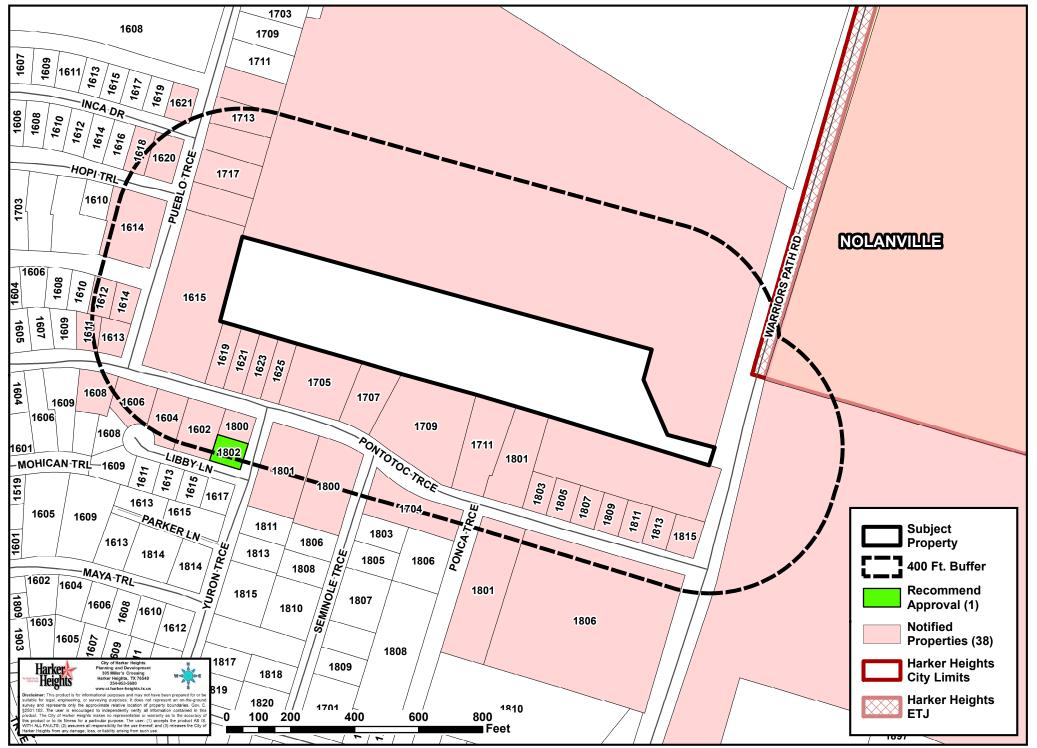




Future Land Use



Notification



TO:	City of Harker Heights
	Planning & Development Department
FROM:	TOD'L PAMILY HOLDIDS WC
	1802 YURON TRACK, H.H. K.S.
	(Address of Your Property that Could
	Be Impacted by this Request)

RE: An application has been made to consider a rezoning request R-1 (One Family Dwelling District) to R-2 (Two Family Dwelling District) on property described as 9.10 acres out of the H.B. Littlefield Survey, Abstract 511, generally located within the 1700 block of Warriors Path, Harker Heights, Bell County, Texas (see attached notification map).

I RECOMMEND APPROVAL OF THE REQUEST 💥 X I RECOMMEND DENIAL OF THE REQUEST 15 ONL Comments: ament

If you desire follow-up regarding this case please provide the best means to contact you (phone, e-mail etc.) below.

Printed Name



Received

JUN 17 2020

Planning & Development

Harker Heights Planning & Development



PLANNING AND ZONING COMMISSION MEMORANDUM

Z20-13

AGENDA ITEM VI-4

FROM: THE OFFICE OF THE DIRECTOR OF PLANNING AND DEVELOPMENT DATE: JUNE 24, 2020

CONDUCT A PUBLIC HEARING TO DISCUSS AND CONSIDER RECOMMENDING AN ORDINANCE TO CHANGE ZONING DESIGNATION FROM R-1 (ONE FAMILY DWELLING DISTRICT) TO PD-B (PLANNED DEVELOPMENT BUSINESS DISTRICT) ON PROPERTY DESCRIBED AS A 14.908 ACRE TRACT OF LAND LOCATED IN THE J.M. CROSS SURVEY, ABSTRACT NO. 179, GENERALLY LOCATED AT 12025 E. KNIGHTS WAY (E. FM 2410), HARKER HEIGHTS, BELL COUNTY, TEXAS.

EXPLANATION:

The applicant, TEMBEL Developments LLC, has requested consideration of a Planned Development – Business (PD-B) rezoning to allow a Recreational Vehicle (RV) Park use in place of a previously existing Mobile Home Park. The Planned Development-Business (PD-B) is located along East Knights Way (E. FM 2410) and falls within the city limits of Harker Heights. The subject location is generally located at 12025 E. Knights Way (E. FM 2410) and is within a rural developing area of the City and consists of approximately 14.908 acres. The PD-B is planned for the creation of a recreational vehicle park with related commercial amenities.

The applicant is the current owner of Basin RV Resort located just beyond Harker Heights City Limits at 10502 E. FM 2410. The owner's intention is to open a second RV Resort location within the Harker Heights city limits and provide additional recreational vehicle camping, vacation cabin rentals, and various amenities.

Zoning: Planned Development - Business

The Planned Development District accommodates planned associations of uses developed as integral land use units such as industrial districts, offices, commercial or service centers, shopping centers, residential developments of multiple or mixed housing including attached single-family dwellings or any appropriate combination of uses which may be planned, developed or operated as integral land use units either by a single owner or a combination of owners. A Planned Development District may be used to permit new or innovative concepts in land utilization not permitted by other zoning districts in this chapter. While greater flexibility is given to allow special conditions or restrictions which would not otherwise allow the development to occur, procedures are established herein to insure against misuse of increased flexibility (City of Harker Heights (COHH) Code §155.036).

COHH Code §155.036 (B) (2) Permitted Uses:

Planned Development - Business (PD-B). All uses permitted in the B-l through B-5 zoning districts (except sexually-oriented businesses) are permitted in a PD-B development. Alcoholic beverages sale and service are allowed in the wet area only, subject to applicable regulations.

ANALYSIS:

Service Availability

Streets – The property will be served by access onto East Knights Way (East Farm-to-Market 2410) a TXDOT maintained roadway designated as a Principal Arterial street in the City of Harker Heights (per Mobility 2030 – Thoroughfare Plan).

Utilities – The location of the RV Resort within the City Limits of Harker Heights is a predominately rural location with intermittent utility connections. Various public utilities are immediately available to serve the subject property. A summary of these services is as follows:

- Sanitary Sewer A 10" sanitary sewer line and manhole is located roughly 290 feet west of the most western property line boundary along the frontage of E. Knights Way.
- Water A 16" water line is located along E. Knights Way and extends the entire property frontage (roughly 1,000 feet).
- Electricity, Telephone, and other Utilities Electricity, telephone, and other utility services are available adjacent to the subject property.

Fire Protection

Fire protection is provided by the City of Harker Heights Fire Department with the nearest station being Station #2 located at 3207 Stillhouse Lake Road. Three (3) Fire Hydrants are located along the south side of E. Knights Way and are located immediately beyond the subject property parcel boundaries. Additional fire requirements will be determined during the permitting phase of the project.

Knights Way Overlay

The subject property falls within the District One Overlay – The Knights Way Overlay and shall comply with all applicable commercial design goals and guidelines as stated in The Knights Way Overlay manual.

Land Use Regulations

Harker Heights Comprehensive Plan 2007 identifies the future land use plan and projects the subject parcel to be Commercial along the frontage of E. Knights Way for approximately 260 feet into the property and the land use identifies the property is designated as Single Family Residential for the remainder of the property to the south.

Surrounding Land Uses

Adjacent land uses include:				
	Existing Land Use	Future Land Use	Zoning	
North	Extraterritorial Jurisdiction (ETJ) - Residential	ETJ	ETJ	
South	ETJ - Residential	ETJ	ETJ	
East	Vacant	Vacant Single Family		
West	Vacant	Commercial/Single Family	R-1	

According to the Future Land Use Map within the 2007 Comprehensive Plan, the property is designated as Commercial along the frontage of E. Knights Way and Single Family Residential towards the rear of the property. The zoning classification as PD-B will require that the development consist of at least 5 acres, provide an open space landscape or screening buffer between land uses, and be located along an arterial street. The development complies with all minimum requirements for a Planned Development Business district. The development falls within the Knights Way Overlay District and must comply with all regulations as outline in the Overlay manual. The proposed use will maintain the character, appearance and zoning of commercial property and does not conflict with the 2007 Comprehensive Plan.

Flood Damage Prevention:

No portion of this property lies within the 100 year or 500-year flood hazard areas.

NOTICES:

Staff sent out seven (7) notices to property owners within the 400-foot notification area. Zero (0) responses were received in favor of the request, one (1) response was received providing comments, and one (1) response was received in opposition of the request.

RECOMMENDATION:

Staff reviewed the application and plans submitted by the applicant, taking into consideration the development requirements outlined in the City's Ordinance §155.036 PD - Planned Development District reached the following findings and facts:

The proposed rezoning request to PD-B **does not**:

- 1. Adversely impact existing or permitted uses on abutting sites that cannot be mitigated;
- 2. Adversely affect the safety and convenience of vehicular and pedestrian circulation in the vicinity, including traffic reasonably expected to be generated by the proposed use, and other uses reasonably anticipated in the area considering existing zoning and land uses in the area;
- **3.** Fail to reasonably protect persons and property from erosion, flood or water damage, fire, noise, glare, and similar hazards or impacts; or
- **4.** Adversely affect traffic control or adjacent properties by inappropriate location, lighting, or type of signs.

Staff therefore recommends approval of an ordinance to allow the Planned Development – Business (PD-B) on property described R-1 (One Family Dwelling District) to PD-B (Planned Development Business District) on property described as a 14.908 acre tract of land located in the J.M. Cross Survey, Abstract No. 179, generally located at 12025 E. Knights Way (E. FM 2410), Harker Heights, Bell County, Texas, subject to the following conditions:

- 1. Recreation vehicle housing shall be so harbored on each lot that there shall be at least a forty-two (42) foot distance between recreational vehicles, measured from utility pedestal to utility pedestal.
- 2. No recreation vehicle or accessory building shall be located closer than ten (10) feet from any building, roadway, lot line, or from any property bounding the parcel.

- **3.** A minimum of one (1) parking space constructed of one (1) inch compacted stone or decomposed/crushed granite will be provided for off-street parking for each recreational vehicle.
- **4.** All park lots shall abut upon an internal roadway of not less than twenty-four (24) feet in width, which shall have unobstructed access to any public street, alley, or highway.
- **5.** All internal roadways shall be well marked for visibility in the daytime and all sites will have downward-shielded lighting no higher than six (6) feet off the ground.
- 6. All streets and internal roadways within the parks will be a minimum of two-inch (2") HMAC on a six-inch (6") road base.
- 7. Any interior roadway not connected to a public street on both ends must have a turn around with a minimum radius of eighty (80) feet.
- **8.** Requests for occupancy for any period exceeding six (6) months shall be submitted in writing to the Harker Heights Building Official. Recreational vehicles are permitted to occupy the park for no more than twelve (12) months.
- **9.** A recreational vehicle must be placed on not less than a two-thousand one hundred (2,100) square foot lot.
- **10.** The planned development will have full-time, onsite management.
- **11.** The planned development must screen their waste collection facilities from view along E. Knights Way (E. FM 2410).
- **12.** No on-street parking will be allowed along E. Knights Way (E. FM 2410). Additional parking shall be provided in the park consisting of at least five (5) recreational vehicle parking spaces for the purpose of check-in only.
- **13.** The planned development shall maintain a vegetative buffer and screening fence along all property lines adjacent to occupied residential properties.
- 14. The planned development shall have all the rights and uses of an RV park and the B-3 (Local Business District) zoning district as regulated in the Harker Heights Code of Ordinances.
- **15.** The planned development shall adhere to all other commercial requirements as directed from the City of Harker Heights Code of Ordinances, The Knights Way Overlay, and all current, adopted Building Codes.

ACTION BY THE PLANNING AND ZONING COMMISSION:

- 1. Motion to recommend approval/disapproval of an ordinance to change zoning designation from R-1 (One Family Dwelling District) to PD-B (Planned Development Business District) on property described as a 14.908 acre tract of land located in the J.M. Cross Survey, Abstract No. 179, generally located at 12025 E. Knights Way (E. FM 2410), Harker Heights, Bell County, Texas, with the attached conditions based on staff's facts and findings.
- **2.** Any other action desired.

ATTACHMENTS:

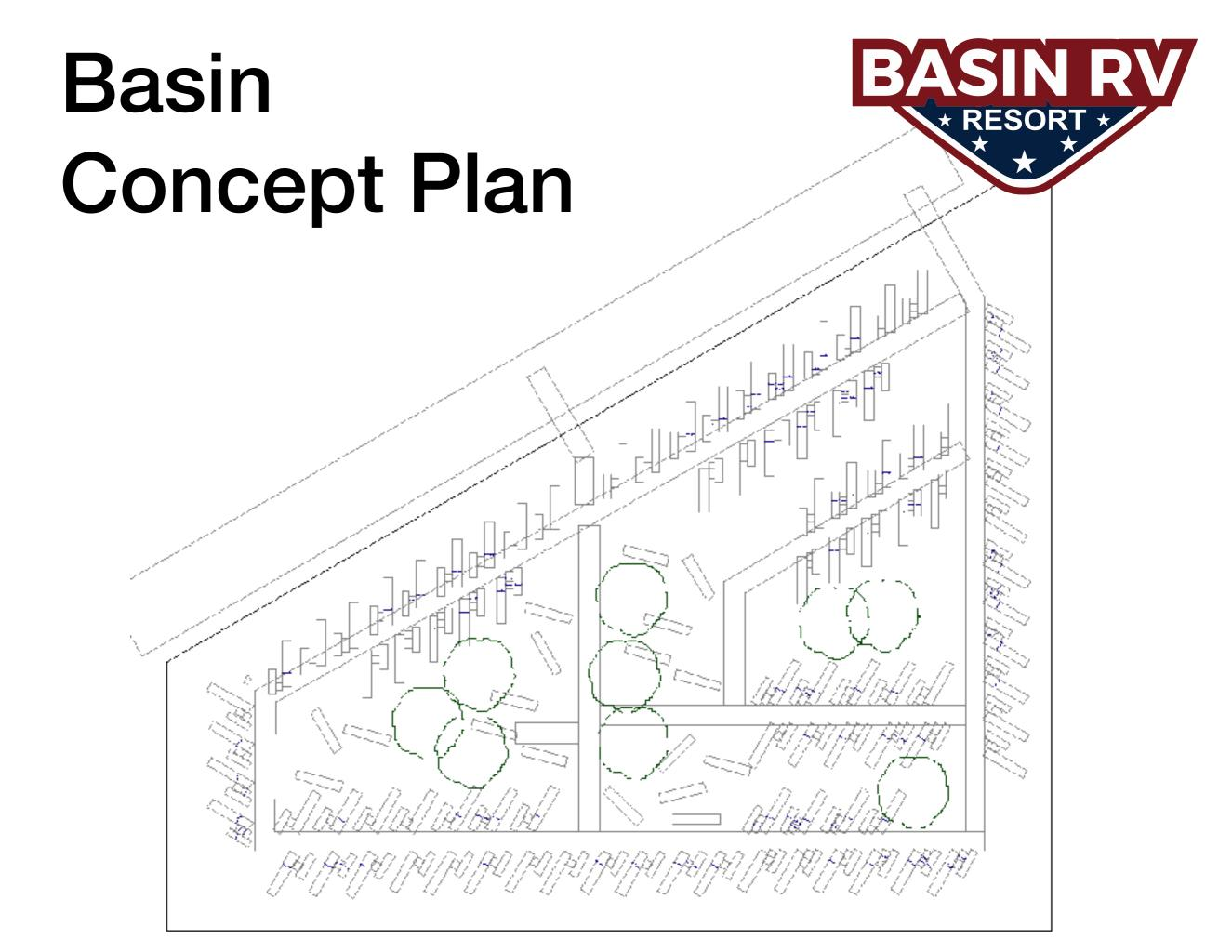
- **1.** Application
- 2. Site Plan
- 3. Basin RV Resort Presentation
- 4. PD-B Proposed Conditions
- **5.** Location Map
- 6. Existing Land Use Map
- 7. Zoning Map
- 8. Future Land Use Map9. Notification Map
- **10.** Citizen Responses

Harker Heights	Regulrements - MUST BE COMPLETE OR WILL NOT BE ACCEPTED*
ty of Harker Heights anning & Development 15 Millers Crossing arker Heights, TX 76548 hone: (254) 953-5647	This application must be completed and returned to the Planning and Development Department of the City Harker Heights, Texas along with the following: 1. Pre-Application Meeting Scheduled 2. Payment of \$200.00 to the City of Harker Heights
roperty Owner(s) Name:	TEMBEL DEVELOPMENTS UL Date: 5-26-2020
	FREDERICK LN.
ity/State/Zip: TEMI	PLE, 72 76502
hone:	E-mail:
egal Description of Prope	
	sifavailable): 12025 KNIGHTS WAY, BELTOH, TK 76513
ot:	Block: Subdivision: Property ID: 125458 Survey:
	a recorded subdivision please submit a copy of a current survey showing the property's proposed to be changed, and/or legal field notes.
roposed Use: RV A	25 2
urrent Zoning Classificatio	
urrent Land Use: V A	ACANT Proposed Land Use: RV RESORT
pplicant's Representative	e (if applicable):
policant's Representative:	KEN EMERY
ppricerre a ricprice and a	
	E-Mail:
hone:	
hone:	Int of the property herein described, herby make application for approval of plans submitted and made a part of the he provisions of the City of Harker Heights Ordinances, and hereby certify that the information provided is true and
hone: being the undersigned applicar oplication in accordance with th orrect to the best of my knowled being the undersigned applicar TEMBEL DEVELUE	Int of the property herein described, herby make application for approval of plans submitted and made a part of the provisions of the City of Harker Heights Ordinances, and hereby certify that the information provided is true and dge and belief. Int, understand that failure to appear to represent a request shall be deemed a request to withdraw the proposal, on will represent the owner.
hone:	Int of the property herein described, herby make application for approval of plans submitted and made a part of the herovisions of the City of Harker Heights Ordinances, and hereby certify that the information provided is true and edge and belief. Int, understand that failure to appear to represent a request shall be deemed a request to withdraw the proposal, or will represent the owner. MEMENTS LLC Where Signature of Property Owner
hone: being the undersigned application in accordance with the theorem of the best of my knowled being the undersigned application TEMBEL DEVELUE TIMBEL DEVELUE TIMBEL DEVELUE WEN EMERSY	Int of the property herein described, herby make application for approval of plans submitted and made a part of the he provisions of the City of Harker Heights Ordinances, and hereby certify that the information provided is true and edge and belief. Int, understand that failure to appear to represent a request shall be deemed a request to withdraw the proposal, or will represent the owner. DE MENTS LUC Where Signature of Property Owner
hone:	Int of the property herein described, herby make application for approval of plans submitted and made a part of the her provisions of the City of Harker Heights Ordinances, and hereby certify that the information provided is true and dge and belief. Int, understand that failure to appear to represent a request shall be deemed a request to withdraw the proposal, or will represent the owner. DE MENT'S LLC Where Signature of Property Owner Signature of Representative DRE ME ON THIS27+h
hone:	Int of the property herein described, herby make application for approval of plans submitted and made a part of the her provisions of the City of Harker Heights Ordinances, and hereby certify that the information provided is true and dege and belief. Int, understand that failure to appear to represent a request shall be deemed a request to withdraw the proposal, or will represent the owner. DE MENT'S LLC Where Signature of Property Owner Signature of Representative DRE ME ON THIS _ 27+h _ DAY OF _ May20 _ JESSICA L. SUEP Notary Public, State of

Plan 1 - 15 Acres / Harker Heights Basin RV Park 12025 East Knights Way Belton, TX 76513

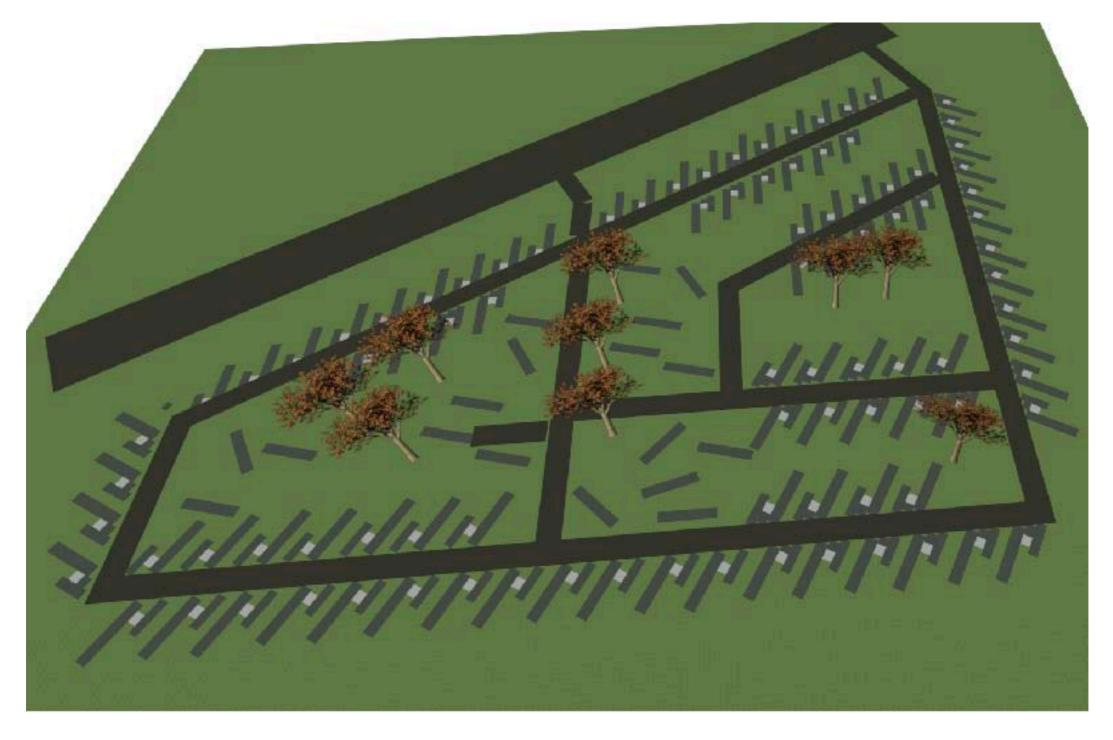
95 Full Hook-up RV Sites 18 Cabins / Cottages Lodge / Laundromat / Pool Walking Trails Dog Park Gated





Concept Plan 93 RV / 13 Cottages





Basin RV Resort - Harker Heights

TUTAN



Park Features

- Gated / Secure
- Walking Trails
- Indoor Heated Pool
- Outdoor Pool
- 24 Hour Video Surveillance
- Asphalt Roads
- Bark Park
- Overflow Parking Area
- Full-time Staff
 - Manager
 - Housekeeping
 - Park Maintenance
- Daily / Weekly / Monthly
- Convenience Store / Vending
- ADA Restrooms
- 24 hour Rec Room
- 24 hour Laundry Facility

Site Features

- Back in Sites / Pull thru Sites
- Concrete Patio and Picnic Tables
- 2 car parking
- Grass / Trees All Sites
- LED Photocell lights at sites
- Full Hookup

Cottage Features

- Furnished efficiency cabins
- 2 car parking
- Kitchen / Living / Bath / Patio

FM 2410 - Belton

















Around the Lodge


















Reception

Rec Room




Private ADA Restrooms












24 Hour Laundry







Bark Park



Frontage



RV Sites









Trees & Shade











Ribbon Cutting







Hark Heights / Belton Chamber



Social - Friends


















- Retirees
- Visitors/Family
- Project Talent
- Students
- Military
- Vacationers
- Lifestyle Choice



Basin RV Resort 10502 FM 2410 Belton, TX 76513 info@basinrv-park.com

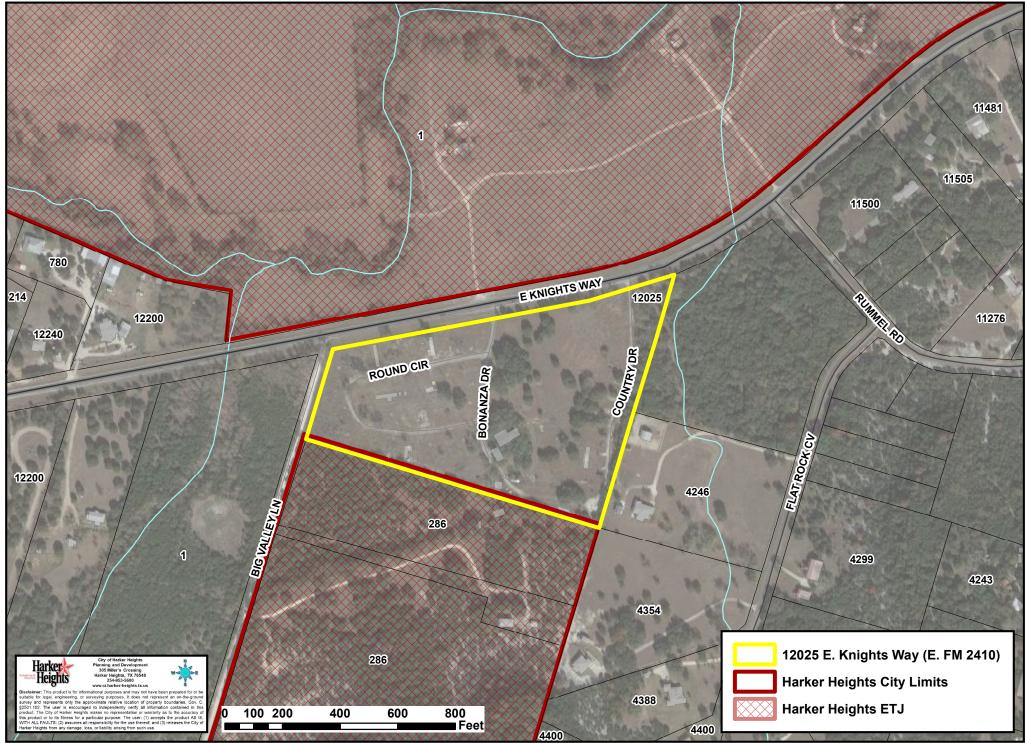
254-393-1450 www.basinrv-park.com

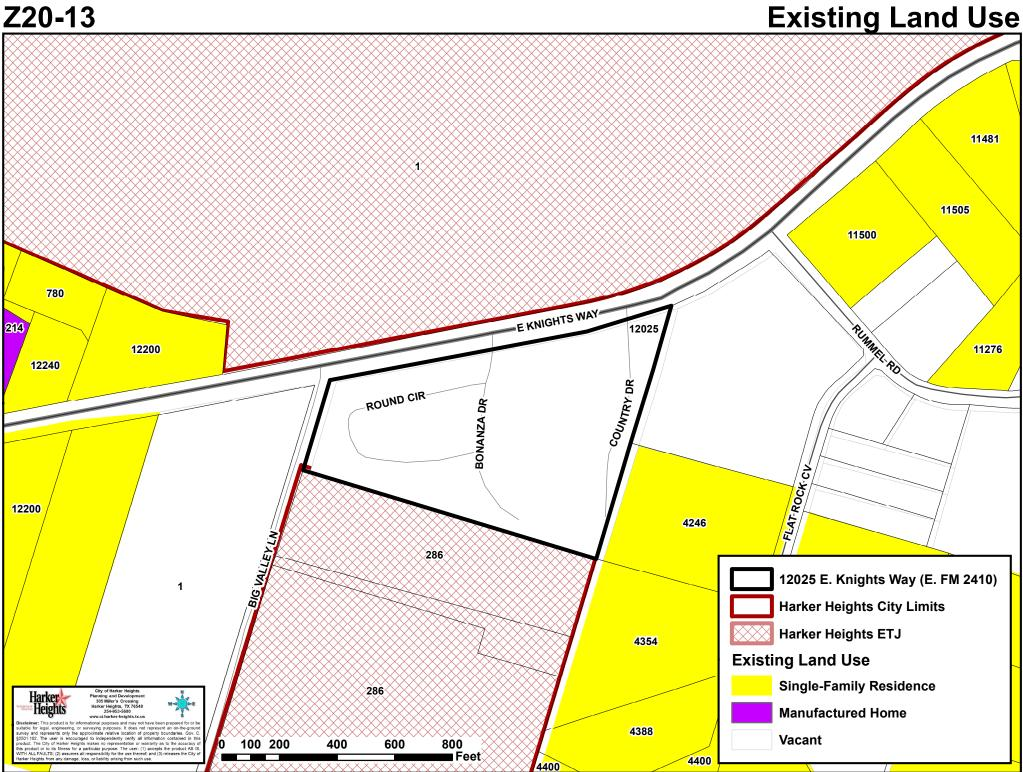
Conditions for PD-B

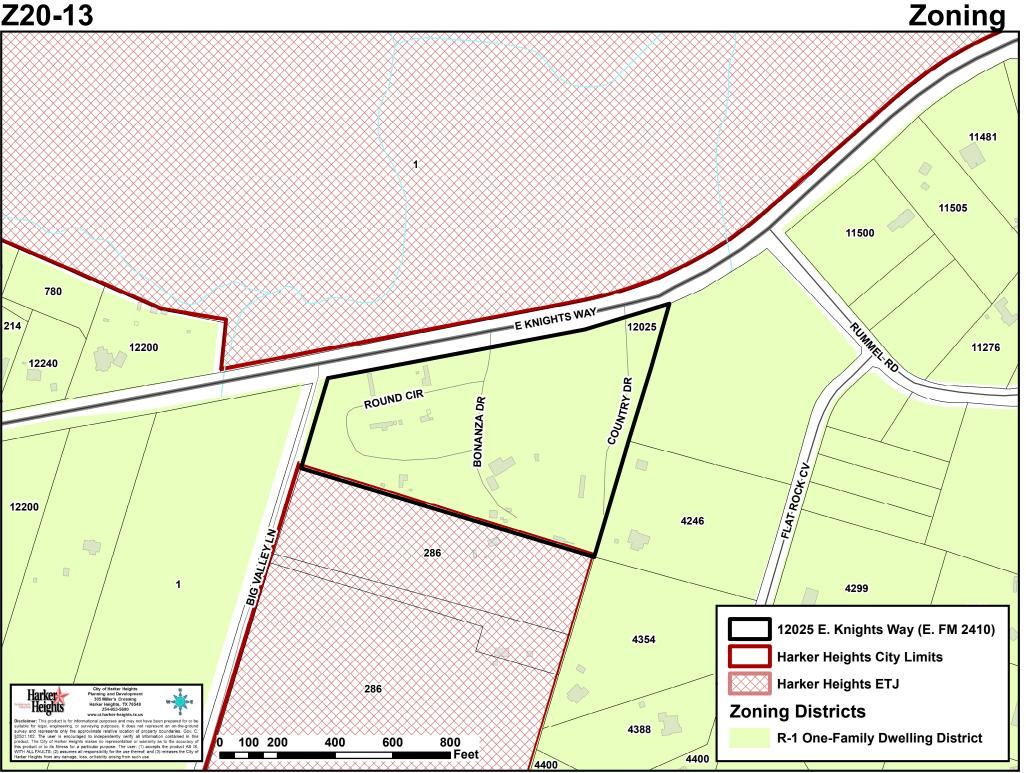
12025 E. Knights Way (E. FM 2410) Case No.: Z20-13

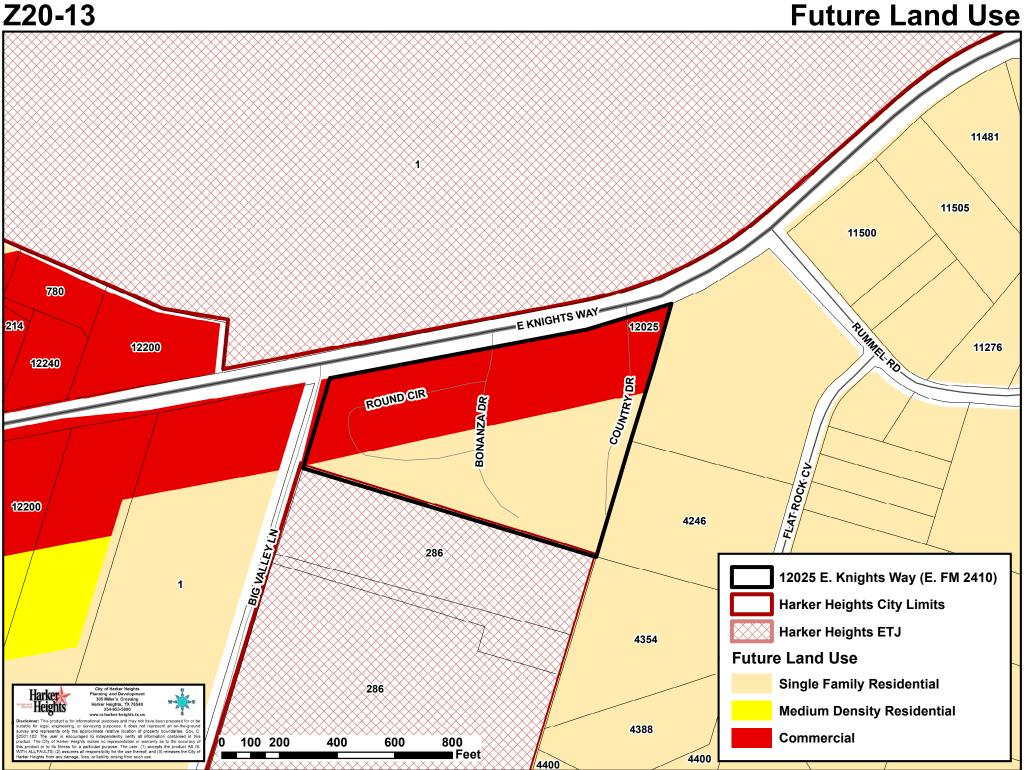
- 1. Recreation vehicle housing shall be so harbored on each lot that there shall be at least a forty-two (42) foot distance between recreational vehicles, measured from utility pedestal to utility pedestal.
- 2. No recreation vehicle or accessory building shall be located closer than ten (10) feet from any building, roadway, lot line, or from any property bounding the parcel.
- **3.** A minimum of one (1) parking space constructed of one (1) inch compacted stone or decomposed/crushed granite will be provided for off-street parking for each recreational vehicle.
- **4.** All park lots shall abut upon an internal roadway of not less than twenty-four (24) feet in width, which shall have unobstructed access to any public street, alley, or highway.
- 5. All internal roadways shall be well marked for visibility in the daytime and all sites will have downward-shielded lighting no higher than six (6) feet off the ground.
- 6. All streets and internal roadways within the parks will be a minimum of two-inch (2") HMAC on a six-inch (6") road base.
- 7. Any interior roadway not connected to a public street on both ends must have a turn around with a minimum radius of eighty (80) feet.
- **8.** Requests for occupancy for any period exceeding six (6) months shall be submitted in writing to the Harker Heights Building Official. Recreational vehicles are permitted to occupy the park for no more than twelve (12) months.
- **9.** A recreational vehicle must be placed on not less than a two-thousand one hundred (2,100) square foot lot.
- **10.** The planned development will have full-time, onsite management.
- **11.** The planned development must screen their waste collection facilities from view along E. Knights Way (E. FM 2410).
- **12.** No on-street parking will be allowed along E. Knights Way (E. FM 2410). Additional parking shall be provided in the park consisting of at least five (5) recreational vehicle parking spaces for the purpose of check-in only.
- **13.** The planned development shall maintain a vegetative buffer and screening fence along all property lines adjacent to occupied residential properties.
- **14.** The planned development shall have all the rights and uses of an RV park and the B-3 (Local Business District) zoning district as regulated in the Harker Heights Code of Ordinances.
- **15.** The planned development shall adhere to all other commercial requirements as directed from the City of Harker Heights Code of Ordinances, The Knights Way Overlay, and all current, adopted Building Codes.

Location

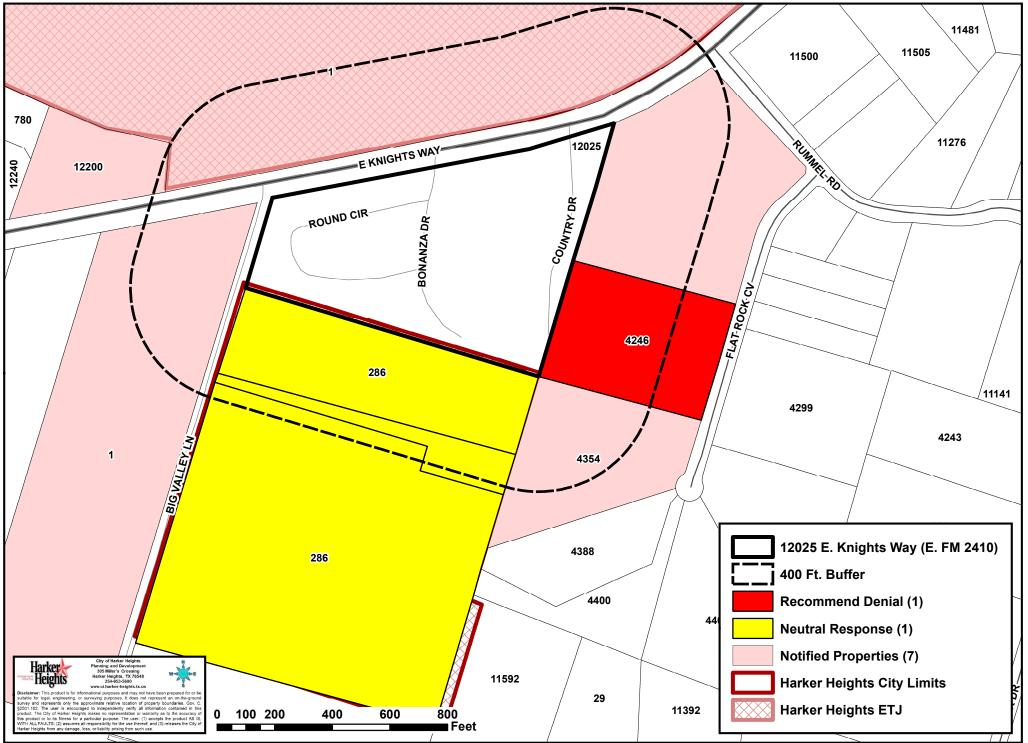








Notification



TO:	City of Harker Heights		
	Planning, & Development Department		
FROM:	Camere WERVER		
	21246 Flat Kock Cove		
	(Address of Your Property that Could		

Be Impacted by this Request)

RE: An application has been made to consider a rezoning request from R-1 (One Family Dwelling District) to PD-B (Planned Development Business District) on property described as a 14.908 acre tract of land located in the J.M. Cross Survey, Abstract No. 179, generally located at 12025 E. Knights Way (E. FM 2410), Harker Heights, Bell County, Texas (see attached notification map).

I RECOMMEND APPROVAL OF THE REQUEST I RECOMMEND DENIAL OF THE REQUEST Comments antezz to gras -Esab Environes ECALA. Dustress would only write unwated

If you desire follow-up regarding this case please provide the best means to contact you (phone, e-mail etc.) below.

181-02 903-602-08 BMULEZ Signature

Do. 15.

Received

JUN 15 2020

Planning & Development

TO:	City of Harker Heights Planning & Development Department			
FROM:	Beverly Brunson			
	286 Big Velley			
	(Address of Your Property that Could Be Impacted by this Request)			

RE: An application has been made to consider a rezoning request from R-1 (One Family Dwelling District) to PD-B (Planned Development Business District) on property described as a 14.908 acre tract of land located in the J.M. Cross Survey, Abstract No. 179, generally located at 12025 E. Knights Way (E. FM 2410), Harker Heights, Bell County, Texas (see attached notification map).

I RECOMMEND APPROVAL OF THE REQUEST

I RECOMMEND DENIAL OF THE REQUEST

Comments		Concerne	l With	the fenein	g for th	his rezoni	ng request.
The	nkgi	<i>9~</i> ³ ,					

If you desire follow-up regarding this case please provide the best means to contact you (phone, e-mail etc.) below.

254-681-6374 Padbrunson@gmail.com

Beverly Brunson Printed Name

June 16,2020 Date

Bevely Brunson Signature

Received

JUN 19 2020

Planning & Development



PLANNING AND ZONING COMMISSION MEMORANDUM

CP20-01

AGENDA ITEM VII-1

FROM: THE OFFICE OF THE DIRECTOR OF PLANNING AND DEVELOPMENT DATE: JUNE 24, 2020

DISCUSS AND CONSIDER A REQUEST BY REBECCA SLENTZ FOR CONCEPT PLAN APPROVAL ON PROPERTY DESCRIBED AS A 2.32 ACRE TRACT OF LAND BEING PART OF THE H.B. LITTLEFIELD SURVEY, ABSTRACT NO. 511, THE LAND HEREIN DESCRIBED BEING ALL OF A CALLED 0.31 ACRES PARCEL DESIGNATED AS TRACT 1 AND A 2.018 ACRE PARCEL DESIGNATED AS TRACT 2, GENERALLY LOCATED NEAR THE INTERSECTION OF PUEBLO TRACE AND PONTOTOC TRACE, HARKER HEIGHTS, BELL COUNTY, TEXAS.

PROJECT DESCRIPTION:

The applicant, Rebecca Slentz, and her representative, Jerome Gomer, have submitted an application for concept plan approval for approximately 2.33 acres of land currently zoned R-2 (Two Family Dwelling District) located near the intersection of Pontotoc and Pueblo Trace. The concept plan called Abooha Toklo outlines three phases of development showing to currently consist of six (6) duplex lots and an extension of Tejas Trail.

Staff has reviewed the submitted concept plan, and have made comments to address utility locations, connectivity, and other pertinent requirements to ensure that all developmental regulations stipulated in the City of Harker Heights Code of Ordinances will be adhered to.

RECOMMENDATION

The comments provided by Staff have been addressed or will be resolved during the platting process, and the submitted concept plan meets the standards and ordinances of the City of Harker Heights. Staff recommends approval of the concept plan request by Rebecca Slentz for Concept Plan approval on property described as a 2.32 acre tract of land being part of the H.B. Littlefield Survey, Abstract No. 511, the land herein described being all of a called 0.31 acres parcel designated as Tract 1 and a 2.018 acre parcel designated as Tract 2, generally located near the intersection of Pueblo Trace and Pontotoc Trace, Harker Heights, Bell County, Texas.

ACTION BY THE PLANNING AND ZONING COMMISSION:

1. Motion to approve/disapprove a request for Concept Plan approval on property described as a 2.32 acre tract of land being part of the H.B. Littlefield Survey, Abstract No. 511, the land herein described being all of a called 0.31 acres parcel designated as Tract 1 and a

2.018 acre parcel designated as Tract 2, generally located near the intersection of Pueblo Trace and Pontotoc Trace, Harker Heights, Bell County, Texas.

2. Any other action desired.

ATTACHMENTS:

- 1. Application
- 2. Concept Plan
- 3. Staff Comments (comments addressed 6/16/2020)
- 4. Location Map



City of Harker Heights Planning & Development 305 Millers Crossing Harker Heights, TX 76548 Phone: (254) 953-5647

Concept Plan Application

Requirements - MUST BE COMPLETED OF WILL NOT BE ACCEPTED

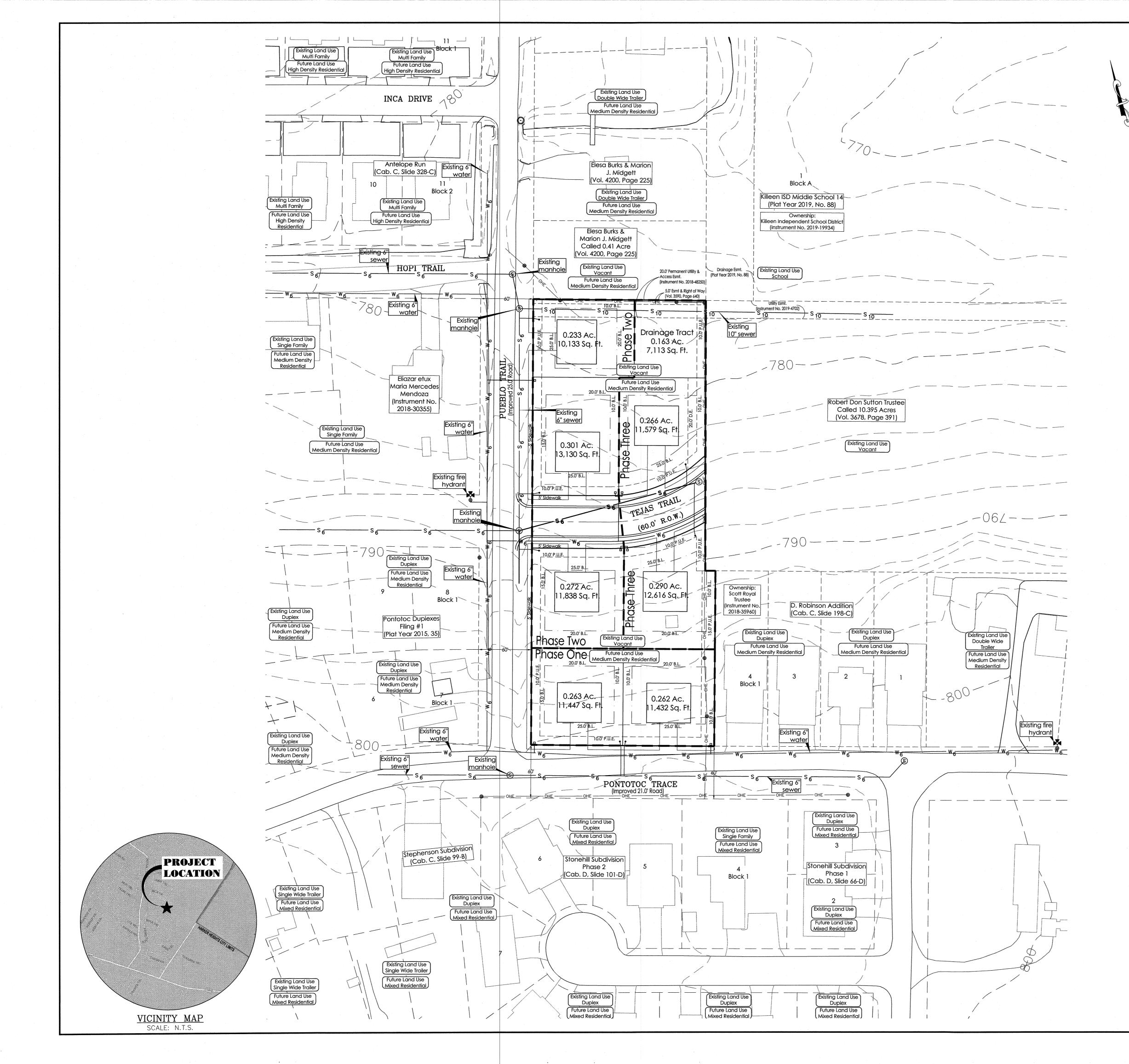
This application must be completed and returned to the Planning and Development Department of the City of Harker Heights, Texas along with the following:

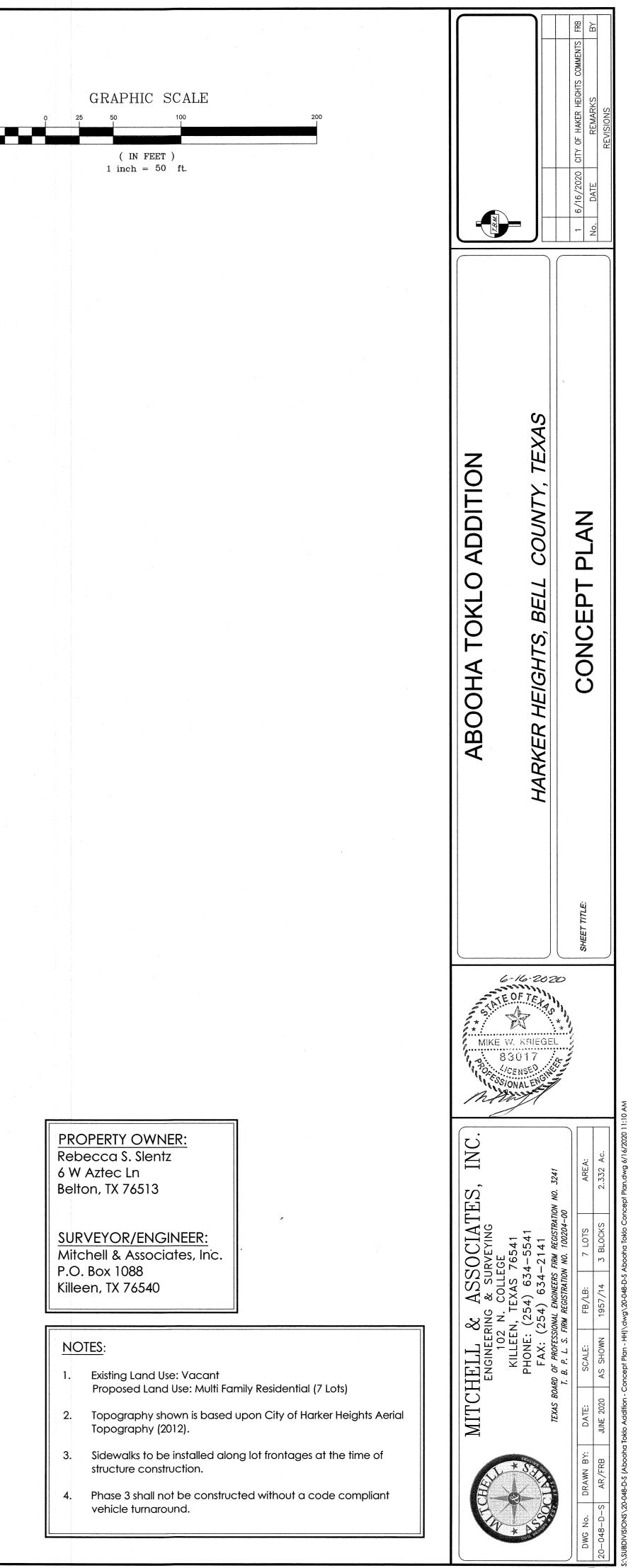
1. Pre-Application Meeting Scheduled 2. Payment of \$50.00 to the City of Harker Heights

The Concept Plan is the initial project layout that provides an opportunity to review and evaluate the impact of a proposed development on the character of the surrounding area in which it is proposed to be located. The process takes into consideration the general form of the land before and after development, as well as the spatial relationship of the proposed structures, open space, landscape areas, parking, and general access and circulation patterns as they relate to the proposed development and the surrounding areas.

Property Information:

Subdivision Name: Abooha TOKIO Addition Date Su	ıbmitted: 63 2020 D
Site Address or General Location: 1615 Pontotoc, HH, Tx 745	48
Zoning: R2 Acreage: 2.332 Propos	ed # of Lots:
Owner Information/Authorization:	
Property Owner: Rebecca 5, 5/cot2	
Address: 6 W. Aztec Lane, Belton, TX 7651	3
Phone: E-Mail:	
Developer: Jerome Gomes	
Address: 15221 Indian Trail	
Phone: E-Mail:	
Engineer/Surveyor: Mitchell & Associates, Inc.	
Address: 102 N. College/ P.O. Box 1088	Killeen, TX 76540
Phone: E-Mail:	
CHECK ONE OF THE FOLLOWING:	
I will represent the application myself.	
hereby designate <u>Secone</u> fores (name of project representative) to act in t processing, representation, and/or presentation of this development application.	he capacity as my agent for submittal,
The property owner and/or their authorized representative must be present at all Planning and Zon Council Meetings at which their plan or plat is on the agenda for discussion or action. Failure of t representative to appear during a meeting may be deemed a withdrawal of th	he developer or their authorized
OWNER SIGNATURE:	<u><u> </u></u>
SWORN AND SUBSCRIBED BEFORE METHIS 3rd DAY OF Me, 2020.	JESSICA M KRIEGEL Notary ID #129598684
NOTARY PUBLIC IN AND FOR THE STATE OF TEXAS MY COMMISSION EXPIRES: 10/17/21	My Commission Expires October 17, 2021
Date Submitted: 637000 STAFF ONLY DO NOT FILL OUT BELOW	Receipt #:
Received By:	Case #: CP20-01





ABOOHA TOKLO ADDITION

CP20-01 – Concept Plan

Plat Distributed to HH Staff: June 3, 2020 Comments Returned to Mitchell & Associates: June 10, 2020 Comments Response: June 16, 2020

Planning & Development

- 1. Revise Pontotoc Trail to Pontotoc Trace Street name has been revised.
- Phases One and Two side yards abutting side streets may have a 15' side street setback. Side yards abutting Pueblo Trail have been revised.
- Please align the proposed street with Tejas Trail.
 The conceptual alignment of Tejas Trail has been revised.

Public Works, Mark Hyde

 <u>Public</u> Per section 154.20(2)(d)(3), the applicant shall site the source of contours depicted and label the elevations.

Source of contour information has been provided.

- Per section 154.20(2)(d)(5), the applicant shall identify the land use for the proposed development and adjoining properties for a distance of 300 feet. Land use for a distance of 300 feet has been provided.
- Per section 154.20(2)(d)(10), the applicant shall provide public utility easements (connectivity for non-municipal utilities) for the entire development. Additional public utility easement have been provided.
- Per section 154.20(2)(d)(11), the applicant shall provide proposed stormwater drainage easements or onsite detention plan for the entire tract.
 A possible drainage tract has been shown. The applicability will be evaluated in future phases.
- 5. Per section 154.20(2)(d)(12), the applicant shall identify the locations of proposed sidewalks.

Location of sidewalks have been provided.

- 6. Per section 154.20(2)(d)(13), the applicant's proposed connectivity plan does not meet current standards for spacing of intersections (greater than 200 feet between the outermost edges of right of way for non-aligned intersections). Applicant shall align the proposed road ROW with the existing Tejas Trail at the intersection with Pueblo. The conceptual alignment of Tejas Trail has been revised.
- Per section 154.20(2)(d)(15), the applicant shall identify all existing and proposed fire hydrants servicing the proposed development. All existing fire hydrants have been shown.

Works, Kristina Ramirez

Consulting Engineer, Otto Wiederhold

Fire Marshal, Brad Alley

 Tejas does not add up The conceptual alignment of Tejas Trail has been revised.

Building Official, Mike Beard

ONCOR, Derex Spencer

1. Oncor to maintain current easements and facilities

Century Link, Chris McGuire

Charter/Spectrum, Shaun Whitehead

ATMOS, Shawn Kelley

Atmos Energy does NOT have gas facilities/mains near this property plat. Atmos cannot warrant the accuracy of these locations without field verification of our assets relative to the property. Final verification of gas main locations can best be obtained through the Statewide One Call System at 1-800-545-6005.

CP20-01

Location

