

William William William

STAGE WAS TO



PLANNING & ZONING COMMISSION WORKSHOP AND MEETING AGENDA HARKER HEIGHTS CITY HALL WEDNESDAY, MAY 30, 2018 - 5:30 P.M.

Notice is hereby given that, beginning at 5:30 P.M. on May 30, 2018, the Planning and Zoning Commission (P&Z) of the City of Harker Heights, Texas, will hold a Workshop; then, beginning at 6:30 P.M. on May 30, 2018, and continuing from day to day thereafter if necessary the Planning and Zoning Commission (P&Z) of the City of Harker Heights, Texas, will hold a Meeting in the Kitty Young Council Chambers of the Harker Heights City Hall at 305 Millers Crossing, Harker Heights, Texas 76548. The subjects to be discussed are listed in the following agenda:

WORKSHOP AGENDA

- I. Convene Workshop at 5:30 P.M.
- II. New Business:
 - 1. Receive & discuss a presentation by Staff regarding the Veteran's Memorial Boulevard Overlay District.
- III. Adjourn Workshop.

MEETING AGENDA

- I. Convene Regular Meeting of the Planning and Zoning Commission and establish a quorum.
- II. Approval of Minutes from the Regular Planning and Zoning Meeting held on April 25, 2018.
- III. Recognition of Affidavits for Conflict-of Interest.
- IV. Report on Development Activity.
- V. Report on City Council actions results of the May 8, 2018 meeting.
- VI. Public Hearings:
 - 1. **Z18-07** Conduct a public hearing to discuss and consider a rezoning request from R-1 (One Family Dwelling District) to R1-R (One Family Rural Dwelling District) on properties described as WITHERS WAY, BLOCK 001, LOT 0001, 3.391AC, identified as Property ID# 467874 generally located at 3200 Comanche Gap Road and property described as A1049BC W H RUSSELL, 2, ACRES 3.3, identified as Property ID# 424038, generally located at 3202 Comanche Gap Road, Harker Heights, Bell County, Texas.

VII. New Business:

1. P18-107 Discuss and consider a request for Preliminary/Final Plat approval for the purpose of extending City infrastructure on property described as A1086BC W E HALL, ACRES 1.033, further identified with Property ID# 130894, generally located at 331 Indian Trail, Harker Heights, Bell County, Texas.

VIII. Citizens to be heard.

IX. Reports from Commissioners.

X. Staff Comments.

XI. Adjournment.

Posted: May 25, 2018 Time: 10:00 A.M.

Ty Hendrick

Ty Hendrick

Planning & Development Administrative Assistant - City of Harker Heights



Minutes of the Regular Meeting of the Harker Heights Planning & Zoning Commission held at the City Hall Building, April 25, 2018

Present:

Larry Robison Chairman
Darrel Charlton Vice-Chair
Noel Webster Secretary
Stephen Watford Commissioner
Colen Wilson Commissioner
Joseph Welch Commissioner
Joshua McCann Commissioner

Absent:

Kendall Cox

Jan Anderson

Alternate-Commissioner

Kay Carey

Commissioner

Commissioner

Staff:

Joseph Molis
Ty Hendrick
Courtney Peres

Director of Planning & Development Planning Administrative Assistant

Courtney Peres Senior Planner Brad Alley Fire Marshal

Mark Hyde Public Works Director

A quorum was established and the meeting was called to order at 6:36 P.M.

The First item on the agenda was the approval of the minutes from the March 28, 2018 meeting. Commissioner Welch made the motion to approve the minutes and Commissioner Wilson seconded the motion. The motion passed unanimously (8-0).

The next item on the agenda was to recognize affidavits for Conflict-of-Interest. Mr. Molis stated that there were no conflicts of interest.

Next, Ms. Peres presented the update on development activity for the City. She stated the City issued (0) zero commercial construction permits, fourteen (14) single-family residential construction permits, and zero (0) duplex permits have been issued for the month of April.

Next was the report on City Council action regarding recommendations resulting from the March 28, 2018 Planning and Zoning Commission meeting.

Under Public Hearings, Ms. Peres presented Z18-05; Conduct a public hearing to discuss and consider a rezoning request from R-1 (One Family Dwelling District) to R-2 (Two Family Dwelling District) on property described as WILDEWOOD ACRES, BLOCK 001, LOT 0009, & 20' STRIP ADJ ON N, identified as Property ID# 32902, generally located at 917 Ramblewood Drive and property described as WILDEWOOD ACRES, BLOCK 001, LOT 0008, & 20' STRIP ADJ ON N, identified as Property ID # 32901, generally located at 915 Ramblewood Drive, Harker Heights, Bell County, Texas.

Chairman Robison then opened the public hearing and asked if there was anyone to speak in favor or against the agenda item. There was no one present to speak for or against the request.

Chairman Robison then closed the public meeting. Members of the commission then discussed the request with City Staff. Chairman Robison asked for a motion to approve or disapprove agenda item Z18-05. Commissioner Wilson made a motion for approval based upon staff's recommendations. Commissioner Charlton seconded the motion. The motion passed (7-1) with Commissioner Webster recommending denial.

Under Public Hearings, Mr. Molis presented Z18-06; Conduct a public hearing to discuss and consider a Conditional Use Permit (CUP) request to allow an accessory dwelling unit on property described as Whitten Place, Block 001, and Lot 0009, Property ID #90800, generally located at 1107 Old Oak Road, Harker Heights, Bell County, Texas.

Chairman Robison asked if there was anyone present to represent the request. The applicant Jackeline Fountain, from 1107 Old Oak Road was present to answer any questions. No one was present to speak for or against the request.

Chairman Robison and members of the commission then discussed the request with the applicant and Mr. Molis. Chairman Robison asked for a motion to approve or disapprove agenda item Z18-06. Commissioner Anderson made a motion to approve the agenda item. Commissioner Watford seconded the motion. The motion passed unanimously (8-0).

Chairman Robison asked if there were any staff comments. Mr. Molis stated that there were no staff comments.

Chairman Robison then adjourned the meeting of the Planning and Zoning Commission at 7:16 P.M.

Chairman		
ATTEST:		



AGENDA ITEM #III

FROM: THE OFFICE OF THE DIRECTOR OF PLANNING AND DEVELOPMENT

DATE: MAY 30, 2018

Recognize Affidavits for Conflict-of-Interest – Joseph Molis, Director of Planning & Development



AGENDA ITEM #IV

FROM: THE OFFICE OF THE DIRECTOR OF PLANNING AND DEVELOPMENT

DATE: MAY 30, 2018

Report on Development Activity – Courtney Peres.



AGENDA ITEM #V

FROM: THE OFFICE OF THE DIRECTOR OF PLANNING AND DEVELOPMENT

DATE: May 30, 2018

At the regular called meeting of the Planning and Zoning Commission held April 25, 2018, the Commission forwarded the items below to the City Council at their regular meeting on May 8, 2018.

Z18-05 Conduct a public hearing to discuss and consider a rezoning request from R-1 (One Family Dwelling District) to R-2 (Two Family Dwelling District) on property described as WILDEWOOD ACRES, BLOCK 001, LOT 0009, & 20' STRIP ADJ ON N, identified as Property ID# 32902, generally located at 917 Ramblewood Drive and property described as WILDEWOOD ACRES, BLOCK 001, LOT 0008, & 20' STRIP ADJ ON N, identified as Property ID # 32901, generally located at 915 Ramblewood Drive, Harker Heights, Bell County, Texas.

Planning and Zoning Commission – Approved (7-1) City Council – Approved (5-0)

Z18-06 Conduct a public hearing to discuss and consider a Conditional Use Permit (CUP) request to allow an accessory dwelling unit on property described as Whitten Place, Block 001, and Lot 0009, Property ID #90800, generally located at 1107 Old Oak Road, Harker Heights, Bell County, Texas.

Planning and Zoning Commission – Approved (8-0) City Council – Approved (4-0)



PLANNING AND ZONING COMMISSION MEMORANDUM Z18-07 AGENDA ITEM VI-1

FROM: THE OFFICE OF THE DIRECTOR OF PLANNING AND DEVELOPMENT

DATE: MAY 30, 2018

CONDUCT A PUBLIC HEARING TO DISCUSS AND CONSIDER A REZONING REQUEST FROM R-1 (ONE-FAMILY DWELLING DISTRICT) TO R1-R (RURAL-ONE FAMILY DWELLING DISTRICT), ON PROPERTIES DESCRIBED AS WITHERS WAY, BLOCK 001, LOT 0001, 3.391AC, IDENTIFIED AS PROPERTY ID# 467874 GENERALLY LOCATED AT 3200 COMANCHE GAP ROAD AND PROPERTY DESCRIBED AS A1049BC W H RUSSELL, 2, ACRES 3.3, IDENTIFIED AS PROPERTY ID# 424038, GENERALLY LOCATED AT 3202 COMANCHE GAP ROAD, HARKER HEIGHTS, BELL COUNTY, TEXAS.

EXPLANATION:

The applicant is requesting a change from the current zoning of R-1 (One-Family Dwelling District) to R1-R (Rural One Family Dwelling) on property located at 3200 and 3202 Comanche Gap Road. This request is to enable the applicant to construct an accessory structure that is larger than permitted in the R-1 zoning district. The R1-R zoning district was created to allow residents in the rural portions of the City to develop their properties with non-commercial agricultural uses and for construction of larger accessory structures. Per the City's Code of Ordinance Section 155.021 of the R1-R zoning district, the applicant must have a minimum of two acres which will allow for an accessory structure no greater than 5,000 square feet in size.

The applicant wishes to use the accessory structure for gardening/storage. The applicant's property consists of two (2) lots and approximately 6.69 total acres of land. One lot (3200 Comanche Gap Road) consists of the primary residence while the second lot (3202 Comanche Gap Road) remains vacant. Harker Heights Code of Ordinances §155.040(C) (8) states:

Multiple adjacent lots owned by same owner(s). A side or rear property line of an unimproved adjacent lot may be encroached upon by a primary structure or accessory structure, if the lots are owned by the same owner(s) and a primary structure exists or is being constructed on one lot. The two platted lots will be considered as one lot, with all the rights and restrictions/regulations that govern a single platted lot. No building permits will be issued for construction of a primary building on the encroached upon lot unless it is replatted to meet the minimum requirements.

Staff has discussed the applicant's options and the applicant understands that an accessory structure cannot be placed completely on 3202 Comanche Gap Road but must either straddle the lot line of 3200 and 3202 Comanche Gap Road or be placed so that the structure is completely on 3200 Comanche Gap Road.

Existing Use:

The property at 3200 Comanche Gap Road consist of the applicant's residence. Surrounding properties include single family residences to the east of the property. The subject property is surrounded by vacant land to the south, west and north. A survey of the area shows that most of the properties along Comanche Gap Road consists of larger lots with various sized accessory structures. Staff therefore believes the proposed rezoning with its intended use will not likely have any adverse impacts on the community.

Zoning:

Current zoning for the property is R-1 (One-Family Dwelling District). Adjacent and surrounding properties are zoned R-1 (One-Family Dwelling District). The City zoning map shows existing R1-R zoned properties in the surrounding vicinity; hence this property, if rezoned, will not be the first R1-R zoned property in the area. It is therefore likely the proposed rezoning from R-1 to R-1 R will not have any adverse impacts on the surrounding zoning districts.

Future Land Use:

The subject properties are currently located in an area designated as Single Family Residential. The proposed use of the properties will not affect the property's use as a single family residence. The rezoning, if approved, will also not alter the use of the property's primary function as a residence. The proposed use and rezoning will therefore maintain the ideals of the neighborhood's designation as Single Family Residential. Therefore the proposed rezoning and intended use would be consistent with the 2007 City of Harker Heights Comprehensive Plan.

Flood Damage Prevention:

No portion of this property lies within the 100 year or 500 year flood hazard areas.

Notices:

Staff sent out twenty (20) notices to property owners within the 400 foot notification area. Zero (0) responses were received in favor of the request, and One (1) response was received in opposition of the request.

RECOMMENDATION:

Staff recommends approval of a rezoning request from R-1 (One-Family Dwelling District) to R1-R (Rural-One Family Dwelling District), on property described as Withers Way, Block 001, Lot 0001, 3.391AC, identified as property ID 467874, generally located at 3200 Comanche Gap Road and property described as A1049BC W H Russell, 2, Acres 3.3, identified as Property ID# 424038, generally located at 3202 Comanche Gap Road, Harker Heights, Bell County, Texas based on the following;

- 1. The rezoning request is consistent with the Future Land Use Plan.
- 2. The proposed use would not likely have any adverse impacts on adjoining uses.
- 3. The property is in an area intended for R1-R zoning and uses.

ACTION BY PLANNING AND ZONING COMMISSION:

- Motion to recommend approval/disapproval of a rezoning request from R-1 (One-Family Dwelling District) to R1-R (Rural-One Family Dwelling District), on property described as Withers Way, Block 001, Lot 0001, 3.391AC, identified as property ID 467874, generally located at 3200 Comanche Gap Road and property described as A1049BC W H Russell, 2, Acres 3.3, identified as Property ID# 424038, generally located at 3202 Comanche Gap Road, Harker Heights, Bell County, Texas based on staff's recommendation and findings.
- 2. Any other action deemed necessary.

ATTACHMENTS:

- 1. Application
- 2. Location Map
- 3. Zoning Map
- 4. Existing Land Use Map
- 5. Future Land Use Map
- 6. Notification Area Map
- 7. Citizen Responses



City of Harker Heights

Planning & Development 305 Millers Crossing Harker Heights, TX 76548 Phone: (254) 953-5647

Rezoning Request Application

Requirements - MUST BE CONPLETE OR WILL NOT BE ACCEPTED

This application must be completed and returned to the Planning and Development Department of the City of Harker Heights, Texas along with the following:

- 1. Pre-Application Meeting Scheduled
- 2. Payment of \$200.00 to the City of Harker Heights

Property Owner(s) Name: Name: Name:	Nichael A. Withers	Date: 04/09/2018
Address: 3200 Comanche Ga	p Road	
City/State/Zip: Harker Heigh	ts, TX 76548	
Phone: 254-535-5703		E-mail: michaelawithers@yahoo.com
Legal Description of Prope	rty:	
Location of Property (Address	if available): 3200 € omanche Gap	Road
Lot:	Block:	Subdivision:
Acres:3.3	Property ID: 424038	Survey:
For properties not in a	recorded subdivision please subm	t a copy of a current survey showing the property's proposed to be d/or legal field notes.
Proposed Use: Gardening for	or family use	
Current Zoning Classificatio	n: <u>r</u> -1	Proposed Zoning: R1-R Rural One-Family Dwelling
Current Land Use: None		Proposed Land Use:
Applicant's Representative	(if applicable):	
Applicant's Representative:		
Phone:		E-Mail:
a part of the application in acc	cant of the property herein descr cordance with the provisions of th nd correct to the best of my know	bed, herby make application for approval of plans submitted and made e City of Harker Heights Ordinances, and hereby certify that the ledge and belief.
I, being the undersigned appli proposal, or Michael A. Withers	cant, understand that failure to a	ppear to represent a request shall be deemed a request to withdraw the will represent the owner.
Michael A. L Printed Name of Property Ow	Whers	Signature of Property Owner
5 Villa Co		Signature of Representative
Printed Name of Representati	ve	Signature of representative
Date Submitted: 4/12/18 Received By: 1 Poll	STAFF ONLY	DO NOT FILL OUT BELOW
	Dro_A	Populication Meeting Receipt #: 0/3339//



City of Harker Heights Planning & Development 305 Millers Crossing Harker Heights, TX 76548 Phone: (254) 953-5647

Rezoning Request Application

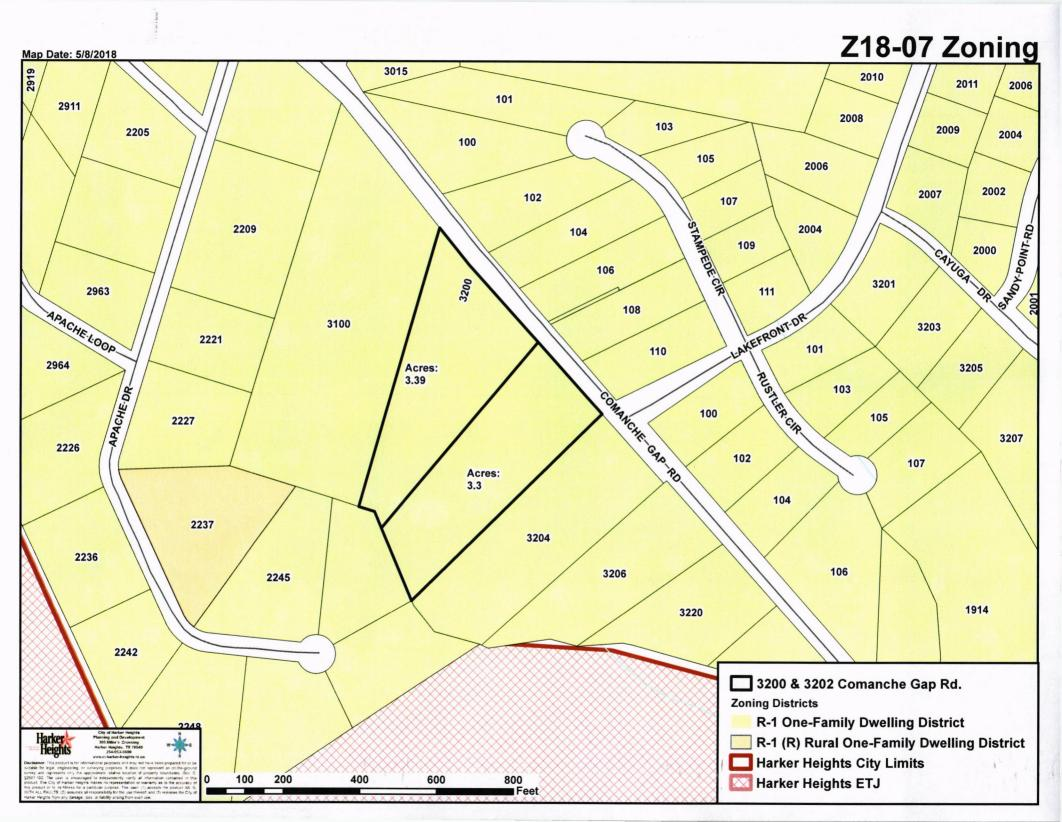
Requirements - MUST BE COMPLETE OR WILL NOT BE ACCEPTED

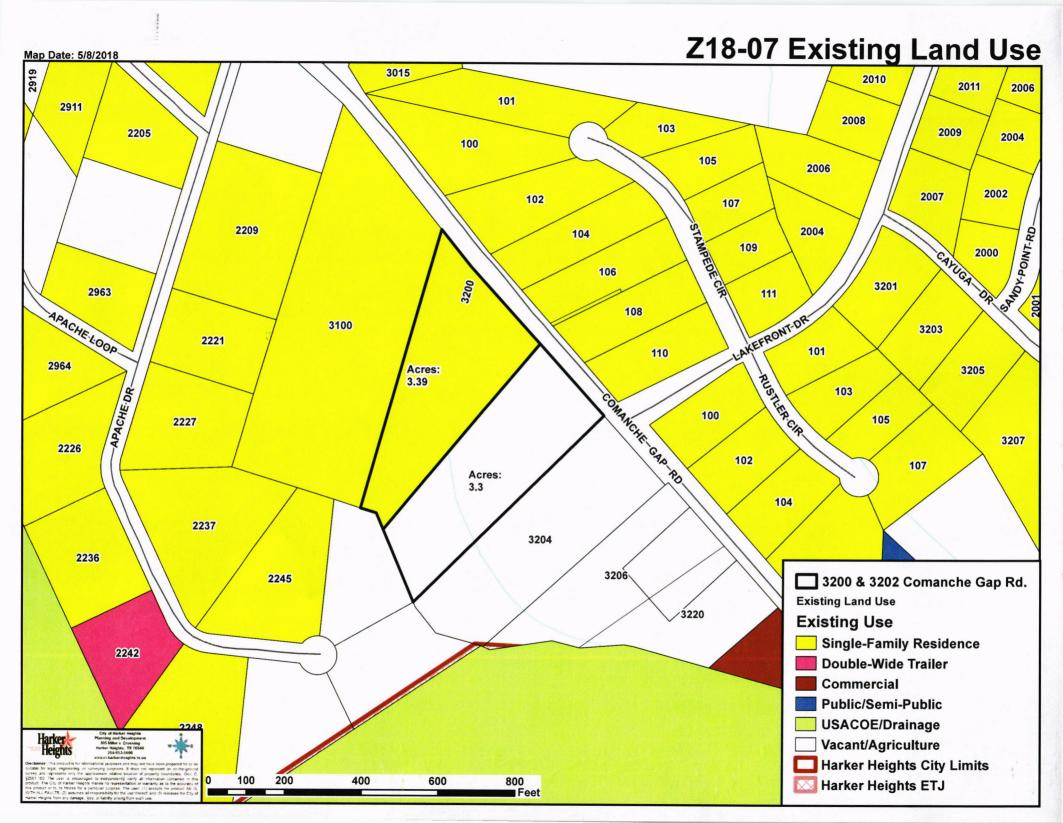
This application must be completed and returned to the Planning and Development Department of the City of Harker Heights, Texas along with the following:

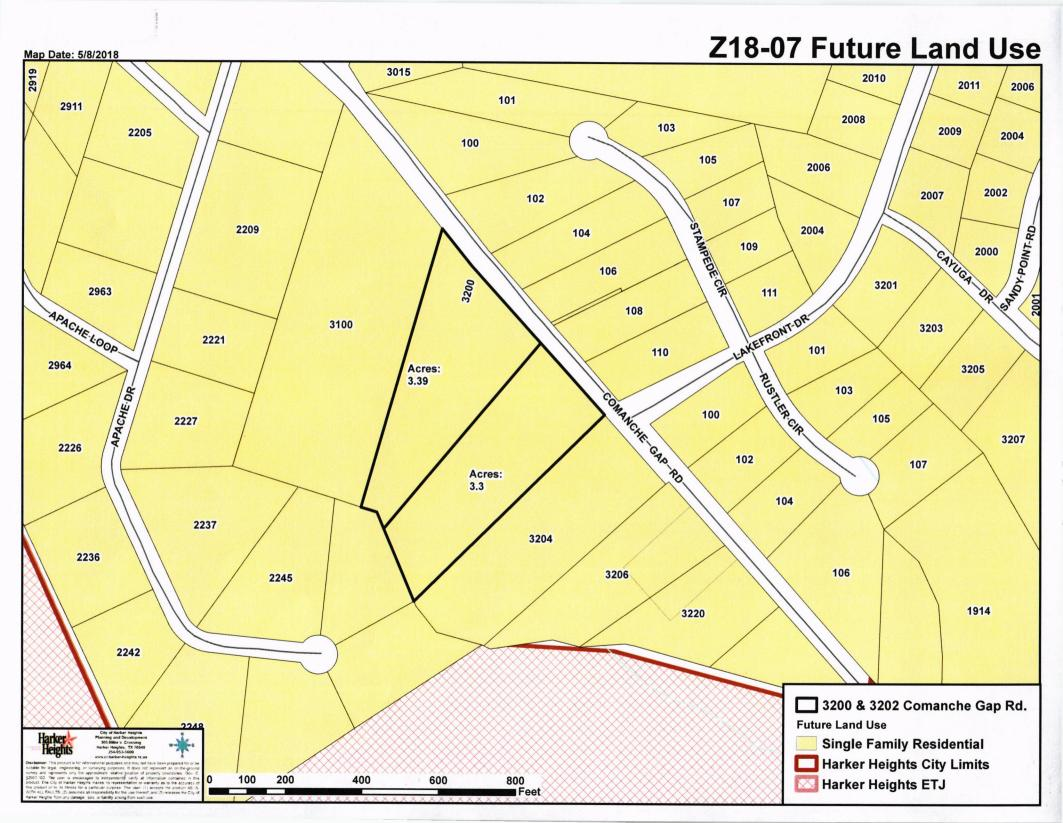
1. Pre-Application Meeting Scheduled

2. Payment of \$200.00 to the City of Harker Heights

Property Owner(s) Name: Michael A. With	Parker Date: 04/09/2018
Address: 3200 Comanche Gap Road	
City/State/Zip: Harker Heights, TX 76548	
Phone: 254-535-5703	E-mail: michaelawithers@yahoo.com
Legal Description of Property:	Tenaciam resignation
Location of Property (Address if available): 32	200 Comanche Gap Road
Lot: Block:	Subdivision:
Acres: 3.3 Property II	D: 424038 108499 Survey:
For properties not in a recorded subd	vision please submit a copy of a current survey showing the property's proposed to be changed, and/or legal field notes.
Proposed Use: Gardening for family use	
Current Zoning Classification: r-1	Proposed Zoning: R1-R Rural One-Family Dwelling
Current Land Use: None	Proposed Land Use: Gardening
Applicant's Representative (if applicable	S CONTROL OF THE PARTY OF THE P
Applicant's Representative:	1 B 2000 在11 E 11 E 11 E 11 E 11 E 11 E 11 E
	E-Mail:
I, being the undersigned applicant of the prop a part of the application in accordance with the information provided is true and correct to the being the undersigned applicant, understan	perty herein described, herby make application for approval of plans submitted and made be provisions of the City of Harker Heights Ordinances, and hereby certify that the
Printed Name of Representative Date Submitted: 4/12/18 Received By: 1 Moduli	Signature of Representative STAFF ONLY DO NOT FILL OUT BELOW Pre-Application Meeting Receipt #: 0/3339//
inclined by.	Revised: 2/28/18







Z18-07 Notification Map Date: 5/23/2018 APACHE LOOP -SANDY-POINT-RD-APACHE DR RUSTLERGIR Acres: 3.39 Acres: 3200 & 3202 Comanche Gap Rd. 400 Ft. Buffer **Notified Properties (20) Recommend Denial (1)** Harker Heights City Limits 100 200 Harker Heights ETJ

Received


SENT: WEDNESDAY, MAY 16, 2018 DUE BACK NO LATER THAN MAY 25, 2018

MAY 23 2018

Planning & Development

City of Harker Heights

FROM:



(Address of Your Property that Could Be **Impacted** by this Request)

RE: An application has been made to consider recommending a rezoning request from R-1 (One-Family Dwelling District) to R1-R (Rural One-Family Dwelling District) on properties described as WITHERS WAY, BLOCK 001, LOT 0001, 3.391AC, identified as Property ID# 467874 generally located at 3200 Comanche Gap Road and property described as A1049BC W H RUSSELL, 2, ACRES 3.3, identified as Property ID# 424038, generally located at 3202 Comanche Gap Road, Harker Heights, Bell County, Texas (see attached location map).



I RECOMMEND APPROVAL OF THE REQUEST I RECOMMEND DENIAL OF THE REQUEST

Comments:



P18-107

AGENDA ITEM #VII-1

FROM: THE DEPARTMENT OF PLANNING AND DEVELOPMENT

DATE: MAY 30, 2018

DISCUSS AND CONSIDER A REQUEST BY, FOR PRELIMINARY/FINAL PLAT APPROVAL FOR THE PURPOSE OF EXTENDING CITY INFRASTRUCTURE ON PROPERTY DESCRIBED AS ABSTRACT 1086 BELL COUNTY W E HALL, ACRES 1.033, FURTHER IDENITFIED WITH PROPERTY ID# 130894, GENERALLY LOCATED AT 331 INDIAN TRAIL, HARKER HEIGHTS, BELL COUNTY TEXAS.

EXPLANATION:

The applicant has submitted a preliminary/final plat for commercial property consisting of 1.033 acres located off Indian Trail neighboring existing commercial property. In order for the applicant to further construction for additional commercial lease space they must extend a water line to service a new fire hydrant. Current requirements state that fire hydrants for commercial property must be located at a maximum spacing of three hundred (300) feet, as measured along the length of the roadway or as determined by the Fire Code Official. No part of the structure shall be further than five hundred (500) feet from the fire hydrant, as measured by the route that a fire hose would be laid (§150.02 (J) (55).

The property was rezoned to B-4 (Secondary and Highway Business District) on April 10, 2018. The rezone and plat will aid in accommodating the applicant's desire for higher intensity commercial development. The site will access the City of Harker Heights water and wastewater utilities and will be required to extend utilities the length of their property.

The applicant has proposed a request for a waiver per Harker Heights Code of Ordinance §154.60 for the reduction of the front yard setback from twenty-five (25) feet to twenty (20) feet. The existing building on the property currently encroaches into the 25' front setback and is considered existing non-conforming. Staff's investigation of the property determined that construction potentially occurred prior to the adoption of the 25' front yard setback, or that the Indian Trail ROW was expanded when the road was widened. The proposed construction of a new building will be at the rear of the property and will not further obstruct the standard for front yard setbacks. In the near future the Planning Department intends for Indian Trail to be considered as part of the Veterans Memorial

Preliminary engineering plans provided to staff have been reviewed to meet the requirements set out by the City Code of Harker Heights, Harker Heights 2007 Comprehensive Plan, and various adopted National Codes. Further review of the development will be finalized during the permitting process to ensure applicable elements to the site are carried throughout the development of the property.

RECOMMENDATIONS:

The proposed preliminary/final plat has been revised to address all staff comments. Staff recommends approval of a preliminary/final plat for property described as Abstract 1086 Bell County W E Hall Acres 1.033, further identified with Property ID# 130894, generally located at 331 Indian Trail, for the following reasons:

- The plat is consistent with zoning requirements as outlined in §155.031 B-4 (Secondary and Highway Business District) with the addition of a waiver for front yard setbacks.
- The proposed provision and configuration of roads, water, wastewater, drainage and utility easements, and rights-of-way are adequate to serve the lot provided.

ACTION BY PLANNING AND ZONING COMMISSION

- 1. Motion to approve/disapprove a preliminary/final plat for property described as Abstract 1086 W E Hall Acres 1.033, further identified with Property ID# 130894, generally located at 331 Indian Trail.
- 2. Any other action desired.

ATTACHMENTS:

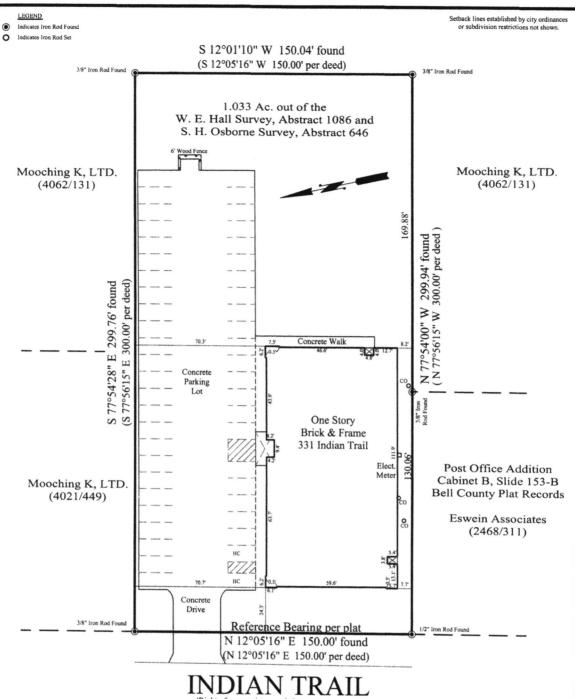
- 1. Application
- 2. Site Plan
- 3. Comment Responses (dated 05/17/18)
- 4. Location Map
- 5. Plat
- 6. Utility Plan



APPLICATION FOR FINAL PLAT APPROVAL **Application Fee \$ 150.00**

City of Harker Heights Planning & Development 305 Millers Crossing Harker Heights, TX 76548 Phone: 254-953-5600

PLAT NAME:	MILLER ADDIT	ION		
NUMBER OF LOTS:	1	NUMBER OF ACRES	1.032	
DATE OF PRELIMINAR	Y APPROVAL:	3		
PROPERTY OWNER:	JAMES MICHAEL	L MILLER		
ADDRESS: PHONE:	331 INDIAN T	RAIL HARKER HEIG	HTS TX	
DEVELOPER:				
ADDRESS: PHONE:				
SURVEYOR/ENG:	KILLEEN ENGIN	NEERING & SURVEY	ING, LTD	
ADDRESS: PHONE:	2901 E. STAN 254-526-3981	SCHLUETER LOOP	KILLEEN, TX	76542
I HEREBY UNDERSTAN	JD AND ACKNOWLE	EDGE:		
AND REGULATIONS A APPROVED. THE SUB WATER LINES, STREI STRUCTURES WITHIN HEIGHTS CODE OF ORI ALL REQUIRED IMPRO HAS BEEN POSTED AN A MAINTENANCE BO QUALITY OF MATER IMPROVEMENTS INCLI ADMINISTERING THE OF EVENT THE SUBDIVIDE COST OF IMPROVEMENT RUN FOR A PERIOD OF 40% OF THE COST OF CALENDAR YEARS.)	ND SHALL CONFORDIVIDER WILL BE INTERS, SEWER LINES INTERSON THE SUBDIVISION DINANCES. WEMENTS HAVE BE DATTACHED IN SUBDIVISION OR SURETY IN RIALS AND WORK UDING THE CITY'S CORRECTION AND/CER DEFAULTS. (BOTOM TO THE CALENDAR YILL IMPROVEMENTS FOR ALL PUBLISIONE CALENDAR YILL IMPROVEMENTS FOR THE CONFORMENTS FOR ALL PUBLISIONE CALENDAR YILL IMPROVEMENTS FOR THE CONFORMENTS FOR THE CON	N ACCORDANCE WITH TO THE SUBSTANTIALLY TO REQUIRED TO INSTALL SO STORM SEWER LINE OF ACCORDING TO SECOND TO SECOND	THE PRELIMINAR AT HIS/HER OWN AT HIS/HER OWN ES, DRAINAGE FACTION 154.45 OF A BOND OR LETT ASSURE COMPLETION FURNISHED TO TENANCE OF AIR THE GUARANTEE OVERED IMPROVEMENT MUST BE FOUNTS LESS STREET IER INSTRUMENTS LL RUN FOR A PE	EXPENSE ALL CILITIES AND THE HARKER TER OF CREDIT ON. ASSURE THE LL REQUIRED MENTS IN THE DR 20% OF THE TS AND SHALL MUST BE FOR RIOD OF TWO
and City Council Meetings developer or their authoriz during a meeting on which the plat or plan.	at which their plan or ed representative to ap	must be present at all Planni plat is on the agenda for disc pear before the Planning an he agenda for discussion or	cussion or action. Fai d Zoning Commission	lure of the or City Council
SIGNED:	WNER	AUTHORIZED AC	GENT (CORPORATION/P	ARTNERSHIP)
SWORN TO AND SUBSCR		HIS DAY OF	April	_, 20_18
NOTARY PUBLIC IN AND FO	R THE STATE OF TEX		3-80-11	Revised 8/17/09



(Right-of-way varies asphalt pavement varies)

NOTE: This survey was made without the benefit of a title commitment. No easements or other matters not known, not shown on the plat of record or observed on the ground, have been shown, noted or located.

KNOW ALL MEN BY THESE PRESENTS, that I, A. W. Kessler, a Registered Professional Land Surveyor (TX 1852), do hereby certify that on December 01, 2003, a survey was made on the ground of a certain tract of land located at 331 Indian Trail, Harker Heights, Texas; said property being the 1.033 acres out of the W. E. Hall Survey, Abstract 1086, and S. H. Osborne Survey, Abstract 646, Bell County, Texas, described in Volume 4180, Page 131, Deed Records of Bell County, Texas. The drawing hereon is a true and accurate representation of the property as determined by said survey. The improvements as shown and are within the boundaries of the property as shown hereon.

THERE ARE NO VISIBLE ENCROACHMENTS OR CONFLICTS, EXCEPT AS SHOWN HEREON

This survey is for the exclusive use of BEB Investments, LLC to convey title and may not be used for any other purpose.

DATE: December 2, 2003

SCALE: 1" = 40'

KILLEEN ENGINEERING & SURVEYING, LTD

2901 E. STAN SCHLUETER LOOP KILLEEN, TEXAS 76542 (254) 526-3981 FAX (254) 526-4351



2901 East Stan Schlueter Loop, Killeen, Texas 76542 Phone: (254) 526-3981 Fax: (254) 526-4351 Visit our website at: www.kesltd.com

May 17, 2018

Ty Hendrick Planning & Development Administrative Assistant City of Harker Heights 305 Millers Crossing Harker Heights, TX 76548

Re: Miller Addition

Below are the comments responses for the above referenced plat.

Planning & Development

1. Please provide FEMA information. (Note has been added to the plat as requested)

2. Please identify a point of beginning on the plat. (Added as requested)

3. Please include 25' front building setback and 10' rear building setback. (Added as requested, the developer requests a 20-foot front building line so that the proposed building setback line does not encroach into the existing building)

4. Ensure we have signed, original field notes and dedication. (Original signed field notes and dedication were delivered to the City.)

Fire Marshall, Brad Alley

1. Fire Lane required. Dead-End fire lanes are not allowed (IFC Amendment Sec. 508.2.5) some form of approved turn around will be required. (Hammer-head fire lane added as requested)

Respectfully,

Michelle E. Lee, PE, RPLS, CFM, CPESC

Killeen Engineering & Surveying, Ltd.

Michelle E. Lee

2901 E Stan Schlueter Loop

Killeen, TX 76542 mlee@kesltd.com

Location Map -Harker-Heights) JUSTIN-L-N-Eastern Hills MS -INDIAN-TRAIL-DR--EASTERN-HILLS-DR-PUT-RIDGE-BLVD_ 331 Indian Trail School 413/ **City Facility** Fire Station Police Station Library/Activities Center 26 0 50 100 Pet Adoption Center

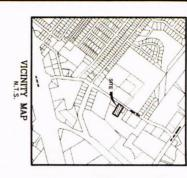
Map Date: 3/1/2018

LOTES.

1. OF - ROM NO FOUND

2. REMANDS ARE MADED ON THE TELAS COORDINATE SYSTEM, CORE, MAD SI (MOSS 98)

2. REMANDS ARE MADED ON THE TELAS COORDINATE SYSTEM, ADMINISTRATION OF THE MADED OF THE MADED ON THE MADED





The Ball County Tar happened Blattle, the tooling authority for all entities in Ball County, Taxon does hearly worthy that little are currently no delinquent toxes due or owing on the property described by this past.

No. of Lots: Acres: roject No.:

2018-004

1.032

Dated this

BELL COUNTY TAX APPRAISAL DISTRICT

design By:

MEL / BCC 1" = 50" 4/23/2018

. 20 AD.

FILED FOR RECORD this

, Plat Records of Bell County, Texas.

. Official Records of Bell County.

. 20 A.D.

NOW ALL MEN BY THESE PRESE

Muchalle E. Lan. 1915 (TX 5772)

Received MAY 17 2018

FINAL PLAT MILLER ADDITION HARKER HEIGHTS, BELL COUNTY, TEXAS

20 , by the Director of Planning and Heights, Bell County, Texas.

ATTEST: City Secretary Mayor, City of Harker Heights

Director of Planning and Development

Attest City Secretary

APPROVED this day of Horker Heights, Bell County.

Secretary, Planning and Zoning Commission Chairperson, Planning and Zoning Commission

. 20 . by the City Council of the City of

APPROVED this day of . 20 , by the Planning and Zoning Commission of the City of Harker Heights, Bell County, Texas.

Notary Public, State of Texas



This instrument was ack by James Michael Miller.

all day of Harch

. 20/8

KILLEEN ENGINEERING & SURVEYING, LTD

2901 E. Stan Schlueter Loop Killeen, Texas 76542 OFFICE: (254) 526-3981 FAX: (254) 526-4351

TBPE REGISTRATION NO. F-4200 TBPLS REGISTRATION NO. 100144-0







6/17/18	all .
Amea	Meagu
Project No.:	2018-004
Acres:	1.032
No. of Lots:	,
Scale:	1" = 50"
Date:	4/23/2011
Design By:	AEN / BC
Sheet No.:	3.00

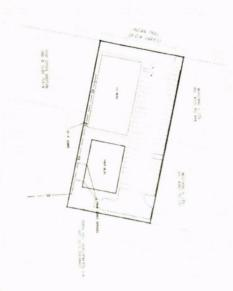
DOMESTIC WATER LAYOUT MILLER ADDITION

HARKER HEIGHTS, BELL COUNTY, TEXAS



KILLEEN ENGINEERING & SURVEYING, LTD

2901 E. Ston Schlueter Loop
Killeen, Texos 76542
OFFICE: (254) 526–3981 FAX: (254) 526–4351
TIBPLE REGISTRATION NO. 100144–00





SANITARY SEWER LAYOUT MILLER ADDITION HARKER HEIGHTS, BELL COUNTY, TEXAS

KILLEEN ENGINEERING

& SURVEYING, LTD

2901 E. Stan Schlueter Loop Killeen, Texas 76542 OFFICE: (254) 526–5981 FAX: (254) 526–4351 TIBPLE REGISTRATION NO. 7–4200 TIBPLE REGISTRATION NO. 100144–00