



### PLANNING & ZONING COMMISSION WORKSHOP & MEETING THE CITY OF HARKER HEIGHTS WEDNESDAY, SEPTEMBER 30, 2020 – 6:00 P.M. VIA TELECONFERENCE

Notice is hereby given that beginning at beginning at 6:00 P.M. on Wednesday, September 30, 2020, the Planning and Zoning Commission (P&Z) of the City of Harker Heights will hold a Workshop; then beginning 6:30 P.M. on Wednesday, September 30, 2020, the Planning and Zoning Commission (P&Z) will conduct a telephonic meeting in order to contain the spread of COVID-19 in accordance with Governor Abbott's declaration of the COVID-19 public health threat and action to temporarily suspend certain provisions of the Texas Open Meetings Act issued on March 16, 2020. The subjects to be discussed are listed in the following agenda:

#### **WORKSHOP AGENDA**

**I. CALL TO ORDER** – Convene a Workshop of the Planning and Zoning Commission.

#### II. WORKSHOP:

- 1. Receive and discuss a presentation regarding the adoption of an ordinance of the City of Harker Heights, Texas amending Section 33.81 of the Code of Ordinances relating to the Building and Standards Commission members appointment, term, alternates, vacancy, and removal, and amending Section 155.231 of the Code of Ordinances relating to the Planning and Zoning Commission terms of members, filling vacancies, and removal.
- **2.** Receive and discuss a presentation regarding the City of Harker Heights 2007 Comprehensive Plan, 2007 Future Land Use Map, and an update to the Future Land Use Map.

#### III. ADJOURNMENT

#### **MEETING AGENDA**

*I.* **CALL TO ORDER** – Convene Regular Meeting of the Planning and Zoning Commission and establish a quorum.

#### II. CONSENT AGENDA:

- **1.** Approval of Minutes from the Regular Planning and Zoning Meeting held on August 26, 2020.
- *III.* Report on City Council results from September 08, 2020 meeting.
- *IV.* Recognition of Affidavits for Conflict of Interest.

#### V. PUBLIC COMMENTS:

1. At this time, comments will be taken from the audience on non-agenda related topics, for a length of time not to exceed three minutes per person. To address the Planning and Zoning Commission, please clearly state your name and address for the Planning & Development Administrative Assistant prior to making a comment. No action may be taken by the Planning and Zoning Commission during Public Comments.

#### **VI. PUBLIC HEARINGS:**

**1. Z20-22** Conduct a public hearing to discuss and consider recommending an ordinance to change the zoning designation from R-1 (One Family Dwelling District) to B-3 (Local Business District), on property described as Fawn Valley, Block Six (6), Lot One (1), generally located at 1702 E. Knights Way (E. FM 2410), Harker Heights, Bell County, Texas.

#### VII. NEW BUSINESS:

- 1. **P20-14** Discuss and consider a request by Jerome Gomer for Preliminary Plat approval for the proposed plat, Sapiah Plains Phase Three, on property described as 1.376 acres of land, being part of H. B. Littlefield Survey, Abstract No. 511, and the land herein described being the remainder of a called 3.379 acre tract conveyed to Jerome Gomer, generally located at 1808 Ponca Trace, Harker Heights, Bell County, Texas.
- 2. CP20-03 Discuss and consider a request by Remco Properties, LLC for Concept Plan approval on property described as 6.917 acres of land, more or less, part of the Cullendar Keele Survey, Abstract No. 991, and the J. Thomlinson Survey, Abstract No. 813, generally located within the 700 block of S. Amy Lane, Harker Heights, Bell County, Texas.

#### VIII. REPORTS FROM COMMISSIONERS

- IX. STAFF COMMENTS
- X. ADJOURNMENT

I, the undersigned authority, do hereby certify that the above Notice of Meeting of the Planning and Zoning Commission of the City of Harker Heights, Texas, was posted at the Harker Heights Municipal Building, and the City of Harker Heights website which is readily accessible to the public at all times, by 10:00 A.M. on Friday, September 25, 2020.

Tiffany Dake

Tiffany Dake, Planning and Development Administrative Assistant

The public may participate remotely in this meeting by dialing-in using:

**United States (Toll Free): 1 877 309 2073** 

**United States:** +1 (571) 317-3129

Access Code: 274-392-485

The public will be permitted to offer public comments telephonically as provided by the agenda. Written questions or comments may be submitted two hours before the meeting to the Planning and Development Department. When submitting your written questions or comments, you must include your Name and Address. Agenda packet and recording of the telephonic meeting will be posted on the City of Harker Heights website at <a href="https://www.ci.harker-heights.tx.us">www.ci.harker-heights.tx.us</a>.



#### Minutes of the Teleconference Meeting of the Harker Heights Planning & Zoning Commission August 26, 2020

Present:

Larry Robison Chairman
Robert Robinson III Vice Chair
Noel Webster Commissioner
Joshua McCann Commissioner
Rodney Shine Commissioner
Stephen Watford Commissioner

Mike Stegmeyer Alternate Commissioner

Absent:

Adam Parker Secretary Kay Carey Commissioner

Nuala Taylor Alternate Commissioner Chris Albus Alternate Commissioner

Staff:

Courtney Peres

Mike Beard

Dan Phillips

Tiffany Dake

Senior Planner

Building Official

GIS Analyst/Planner

Planning & Development

Administrative Assistant

Absent: Joseph Molis Director of Planning & Development

A quorum was established, and the teleconference meeting was called to order at 6:30 PM.

<u>Agenda Item II</u>: Approval of minutes from the July 29, 2020 regular Planning and Zoning Commission meeting. Commissioner Shine made the motion to approve the minutes and Vice Chair Robinson seconded the motion. **The motion passed unanimously (6-0).** 

<u>Agenda Item III</u>: Ms. Peres made a report from the August 11<sup>th</sup> City Council actions regarding recommendations resulting from the July 29, 2020 Planning & Zoning meeting.

<u>Agenda Item IV</u>: Ms. Peres addressed any affidavits for Conflict-of-Interest and stated that there were no conflicts of interest.

Agenda Item V: Public Comments. There was no one present who wished to speak.

#### Agenda Item VI Public Hearings:

1. **Z20-17** Conduct a public hearing to discuss and consider recommending an ordinance to change the zoning designation from B-3 (Local Business District) to B-4 (Secondary and Highway Business District), on property described as 1.26 Acres of land more or less out of the D. Houston Survey, Abstract No. 393, generally located at 126 E. Beeline Lane, Harker Heights, Bell County, Texas.

Ms. Peres explained the applicant's request to change the zoning designation of their property from B-3 to B-4 to use the back part of their property for boat and RV storage.

Chairman Robison asked if they will be required to have concrete or asphalt and Ms. Peres said yes it will need to be an approved surface. Chairman Robison wanted to know if they will be keeping the store and Ms. Peres said yes. Commissioner Webster said this is a good idea and there is enough space.

Chairman Robison then opened the public hearing and asked if there was anyone present to speak in favor or against the agenda item. There was no one present to speak for or against the item.

The applicant was not present to represent the request.

A motion was made by Commissioner Watford to recommend approval of an ordinance to change the zoning designation from B-3 (Local Business District) to B-4 (Secondary and Highway Business District), on property described as 1.26 Acres of land more or less out of the D. Houston Survey, Abstract No. 393, generally located at 126 E. Beeline Lane, Harker Heights, Bell County, Texas. Commissioner Shine seconded the motion. **The motion unanimously passed (6-0).** 

**2. Z20-18** Conduct a public hearing to discuss and consider recommending an ordinance to change the zoning designation from R-1 (One Family Dwelling District) to R-2 (Two Family Dwelling District), on property described as Kern Terrace, Block Two (2), Lot Five (5), generally located at 308 Randy Blvd., Harker Heights, Bell County, Texas.

Ms. Peres explained the applicant's request to change the zoning designation of their property from R-1 to R-2. The applicant would like to build duplexes.

Chairman Robison then opened the public hearing and asked if there was anyone to speak in favor or against the agenda item. There was no one present to speak for or against the item.

The applicant was not present to represent the request.

A motion was made by Commissioner McCann to recommend approval of an ordinance to change the zoning designation from R-1 (One Family Dwelling District) to R-2 (Two

Family Dwelling District), on property described as Kern Terrace, Block Two (2), Lot Five (5), generally located at 308 Randy Blvd., Harker Heights, Bell County, Texas. Commissioner Shine seconded the motion. **The motion passed unanimously (6-0).** 

**3. Z20-19** Conduct a public hearing to discuss and consider recommending an ordinance to change the zoning designation from R-1 (One Family Dwelling District) to R1-R (Rural One Family Dwelling District), on property described as Lot Eighty-Seven A (87A) of Lakeside Hills Section Three Replat, generally located 11539 Orlan Drive, Harker Heights, Bell County, Texas.

Ms. Peres presented the applicant's request to change the zoning designation from R-1 to R1-R. The applicant would like to replace existing out buildings and have a larger building.

Chairman Robison then opened the public hearing and asked if there was anyone to speak in favor or against the agenda item. There was no one present to speak for or against the item.

The applicant, Mr. Dustin Mann, of 10539 Orlan Drive, Harker Heights, TX 76548 was present to speak about his request. Mr. Mann would like to consolidate several outbuildings and build a shop with covered parking to house items that are currently out in the elements like his tractor. Chairman Robison asked Mr. Mann how long he had been living in the home; Mr. Mann stated five (5) years.

A motion was made by Vice Chair Robinson to recommend approval of an ordinance to change the zoning designation from R-1 (One Family Dwelling District) to R1-R (Rural One Family Dwelling District), on property described as Lot Eighty-Seven A (87A) of Lakeside Hills Section Three Replat, generally located 11539 Orlan Drive, Harker Heights, Bell County, Texas. Commissioner Watford seconded the motion. **The motion unanimously passed (6-0).** 

\_\_\_\_\_

4. **Z20-20** Conduct a public hearing to discuss and consider recommending an ordinance to change the zoning designation from R-1 (One Family Dwelling District) to R1-I (One Family Infill Dwelling District), on property described as Kern Acres Second Extension and Revision, Block Eleven (11), Lot One (1), generally located at 605 S. Harley Dr., Harker Heights, Bell County, Texas.

Ms. Peres presented the applicant's request to change the zoning designation from R-1 to R1-I. The applicant would like to have his property rezoned in order to replat his property into two (2) separate lots and then build a single-family home on each lot.

Vice Chair Robinson asked about the two (2) houses on one lot and Ms. Peres elaborated on that, stating the intent of the applicant is to submit a minor plat which will then subdivide the property into two (2) R1-I lots. Commissioner Shine asked if there were

any other infill lots in the neighborhood. Ms. Peres said she did not believe there were any infill lots in this immediate area. However, within the whole city there may be a total of twelve (12) to fifteen (15) infill lots. Chairman Robison stated that there are infill lots on the south side of Valley and one on Juanita and asked what the lot size was of the subject property. Ms. Peres stated that the subject property is approximately 8,945 square feet in size. Commissioner Shine asked if the R1-I designation was designed for someone to take an existing lot and break it in two lots or was it designed to take a lot that might have been the spoils or leftover from other smaller properties. Mr. Shine continued to ask if that was what the designation was for or was it for someone to divide an R-1 (single family) lot and now call it R1-I (single family infill). Ms. Peres stated that it could be used for both designations. Chairman Robison felt like this lot should stay zoned for a single-family. Vice Chair Robinson clarified that the R1-I (single family infill) designation was used for lots that did not meet the square footage requirement for a normal R-1(single family) lot and it was designed to upgrade and put housing in to an area where there were manufactured home or vacant lots. Vice Chair Robinson stated that this was the first time he had heard of splitting one (1) lot into two (2) for an R1-I (single family infill) zoning designation.

The applicant, Bernard Mathews, P.O. Box 1495, Pflugerville, TX 78961 was present to speak about his request. Mr. Mathews stated they had owned this property since the early 90's and it has been a single-family home that was an investment property. Mr. Mathews stated that their plan was to make optimal use of the subject property and after working with Mitchell and Associates they determined they could split the property into two (2) 30 x 40 lots. The configuration would be one (1) home located towards Ruby and one would be on Harley. Chairman Robison asked if they had considered just building one (1) single family home. Mr. Mathews said they did not desire to build just one (1) home because they are looking towards the optimal use of the property. Commissioner Shine asked what happened to the original house. Mr. Mathews stated it had been vacant for a while it ultimately started degrading and the roof failed so they chose to demolish it. Chairman Robison asked when it was last occupied, and Mr. Mathews said their last tenant was in 2008. Chairman Robison asked when the house was demolished, and Mr. Mathews said it was demolished late 2019 or early 2020. Chairman Robison was not sure the subject property could be considered an infill lot. Commissioner Webster stated that he was concerned about safety at the intersection at Harley and West Ruby.

Chairman Robison then opened the public hearing and asked if there was anyone to speak in favor or against the agenda item. There was no one present to speak for or against the item.

Alternate Commissioner Stegmeyer stated that his concerns about the lot and it being smaller than what was shown. Chairman Robison explained that the outline on the map is not necessarily correct and we do have confirmation on the lot size being 8,945 square feet. Chairman Robison stated that using the infill designation for him was to be used for when a lot had no other choice.

A motion was made by Vice Chair Robinson to recommend approval of an ordinance to change the zoning designation from R-1 (One Family Dwelling District) to R1-I (One Family Infill Dwelling District), on property described as Kern Acres Second Extension

and Revision, Block Eleven (11), Lot One (1), generally located at 605 S. Harley Drive, Harker Heights, Bell County, Texas. Chairman McCann seconded the motion. The motion failed (2-4). Vice Chairman Robinson and Commissioner Watford voting for the motion and Chairman Robison, Commissioner Webster, Commissioner Shine, and Commissioner McCann voting against the motion.

Chairman Robison then adjourned the teleconference meeting of the Planning and Zoning Commission at 7:22 P.M.		
Larry Robison, Chairman	DATE:	
Adam Parker, Secretary	DATE:	



# PLANNING AND ZONING COMMISSION MEMORANDUM

Z20-22

## **AGENDA ITEM VI**

FROM: THE OFFICE OF THE PLANNING AND DEVELOPMENT DIRECTOR

DATE: SEPTEMBER 30, 2020

CONDUCT A PUBLIC HEARING TO DISCUSS AND CONSIDER RECOMMENDING AN ORDINANCE TO CHANGE THE ZONING DESIGNATION FROM R-1 (ONE FAMILY DWELLING DISTRICT) TO B-3 (LOCAL BUSINESS DISTRICT), ON PROPERTY DESCRIBED AS FAWN VALLEY BLOCK SIX (6), LOT ONE (1), GENERALLY LOCATED AT 1702 E. KNIGHTS WAY (E. FM 2410), HARKER HEIGHTS, BELL COUNTY, TEXAS.

#### **EXPLANATION:**

The applicant is requesting a change from the current zoning of R-1 (One Family Dwelling District) to B-3 (Local Business District) on property addressed as 1702 E. Knights Way, consisting of approximately three (3) acres of land to allow the applicant to develop the property as a commercial endeavor at a later date. The subject property is located within the Knights Way Overlay Development District which acts to enforce specific design standards intended to improve the appearance and quality of development in the area, as well as mitigate potential conflicts with neighboring residential properties. Any proposed commercial development would have to conform to the required design standards of the Overlay District.

#### **Surrounding Land Uses**

Adjacent land uses include:

	<b>Existing Land Use</b>	Future Land Use	Zoning
North	Vacant/City's Drop Site	Commercial	R-1 (One Family Dwelling District)
South	Single Family Residence	Single Family Residential	R-1
East	Vacant	Single Family Residential	R-1
West	Commercial/Single Family	Commercial/Single Family	R-1/B-4 (Secondary &
VVCSt	Residence	Residential	Highway Business District)

Per the 2007 Comprehensive Plan, the applicant's property is in an area designated as Single Family. The 2007 Future Land Use map has identified the majority properties that front both sides of E. Knights Way (E. FM 2410) as Commercial with exception of the subject property and the property to the immediate east. Staff has determined that the subject property should have the ability to develop as a residential or commercial use due to its abutment of E. Knights Way, which is identified as a Principal Arterial in the Mobility 2030 Thoroughfare Plan. The proposed commercial zoning would likely be of greater value for the land than the current single-family designation, again, due to its abutment of Knights Way. There are existing commercially zoned or used properties in proximity to the subject property, and as such, the proposed use would likely be compatible with the surrounding uses. Staff therefore believes the proposed rezoning with its

intended use will not likely have any adverse impacts on the area and would be consistent with the intent of the 2007 City of Harker Heights Comprehensive Plan and the Mobility 2030 Thoroughfare Plan.

#### Flood Damage Prevention:

No portion of this property lies within the 100 year or 500-year flood hazard areas.

#### **Notices:**

Staff sent out thirty-three (33) notices to property owners within the 400-foot notification area. There were zero (0) responses received in favor of the request, fourteen (14) responses received in opposition of the request within the 400-foot notification area and fifteen (15) responses received in opposition of the request outside of the 400-foot notification area. A total of 29 notices were received in opposition of the request (reference notification map).

#### **RECOMMENDATION:**

Staff recommends approval of an ordinance to change the zoning designation from R-1 (One Family Dwelling District) to B-3 (Local Business District), on property described as Fawn Valley, Block Six (6), Lot One (1), Generally located at 1702 E. Knights Way (E. FM 2410), Harker Heights, Bell County, Texas., based on the following:

- 1. The proposed use and rezoning are compatible with existing uses in the area.
- 2. The proposed use and rezoning represent a "highest and best use" of property likely to remain undevelopable under its current zoning and location.
- 3. The proposed use is consistent with historic and recommended development along Principal Arterial roads as designated in the Mobility 2030 Thoroughfare Plan.

#### **ACTION BY PLANNING AND ZONING COMMISSION:**

- 1. Motion to recommend approval/disapproval of an ordinance to change the zoning designation from R-1 (One Family Dwelling District) to B-3 (Local Business District), on property described as Fawn Valley, Block Six (6), Lot One (1), Generally located at 1702 E. Knights Way (E. FM 2410), Harker Heights, Bell County, Texas.
- 2. Any other action deemed necessary.

#### **ATTACHMENTS:**

- 1. Application
- 2. Location Map
- 3. Existing Land Use Map
- 4. Zoning Map
- 5. Future Land Use Map
- 6. Notification Area Map
- 7. Citizen Responses



**City of Harker Heights** 

Planning & Development 305 Millers Crossing Harker Heights, TX 76548 Phone: (254) 953-5647

# **Rezoning Request Application**

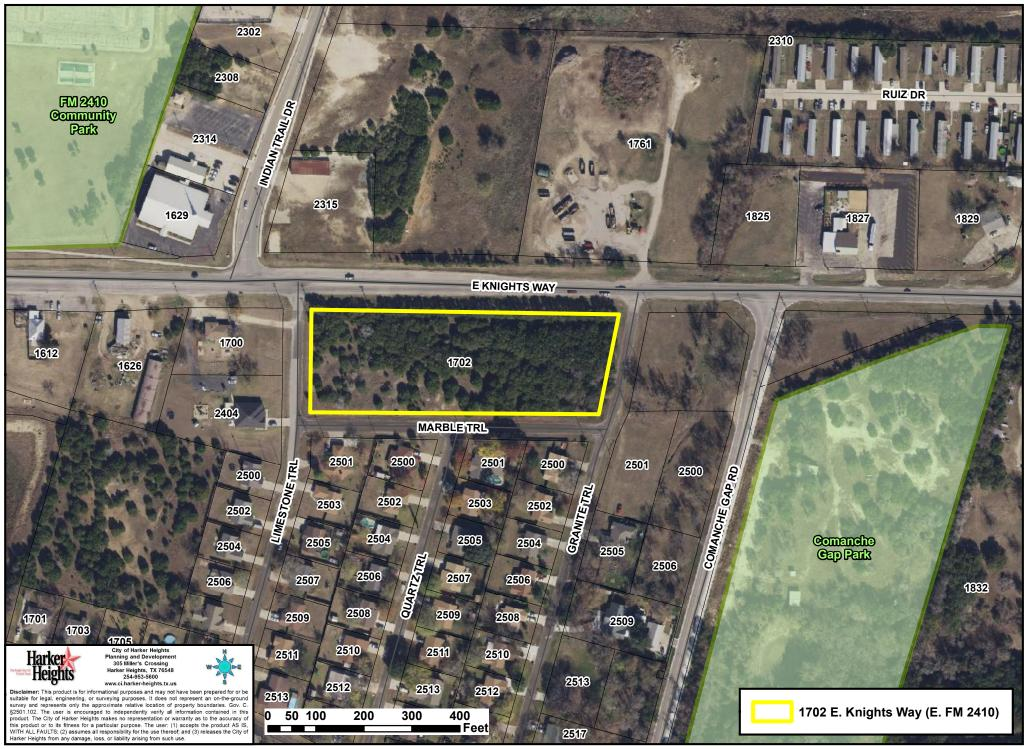
\*Requirements - MUST BE COMPLETE OR WILL NOT BE ACCEPTED\*

This application must be completed and returned to the Planning and Development Department of the City of Harker Heights, Texas along with the following:

- 1. Pre-Application Meeting Scheduled
- 2. Payment of \$200.00 to the City of Harker Heights

Property Owner(s) Name: RAYHAM (LC Date: 9-	2 - <b>2</b> 020
Address: 1702 E Fm 2410	
City/State/Zip: Harker Heights, TX 76548	
Phone: E-mail: Legal Description of Property:	
Location of Property (Address if available): 1702 E. Fm 3410	
Lot: 6 Block: 1 Subdivision: Fawn Va	Mer
Acres: 2.997 Property ID: 71407 Survey: 1/a	
For properties not in a recorded subdivision please submit a copy of a current survey showing the changed, and/or legal field notes.	
Proposed Use: B-3 (commercial)	
Current Zoning Classification: 2 - 1 Proposed Zoning: 2	
Current Land Use: Vacant Proposed Land Use:	Future Restail
Applicant's Representative (if applicable):	
Applicant's Representative: 5elf	
Phone: E-Mail:	
I, being the undersigned applicant of the property herein described, herby make application for approval of pla application in accordance with the provisions of the City of Harker Heights Ordinances, and hereby certify that to correct to the best of my knowledge and belief.  I, being the undersigned applicant, understand that failure to appear to represent a request shall be deemed a member will represent the owner.  R. Hamben	he information provided is true and
Printed Name of Property Owner Signature of Property	Owner
Printed Name of Representative Signature of Represer	ntative
SWORN AND SUBSCRIBED BEFORE ME ON THIS DAY OFDEMONSTRATE, 20	. YVONNE K SPELL  NOTARY PUBLIC STATE OF TEXAS  MY COMM. EXP. 5/5/2022
( I MINIO SPELL )	NOTARY ID 12826060-1
SIGNATURE OF NOTARY PUBLIC MY COMMISSION EXPIRES: 5/5/2022	NOTARY ID 12826060-1
STAFF ONLY DO NOT FILL OUT BELOW	NOTARY ID 12826060-1

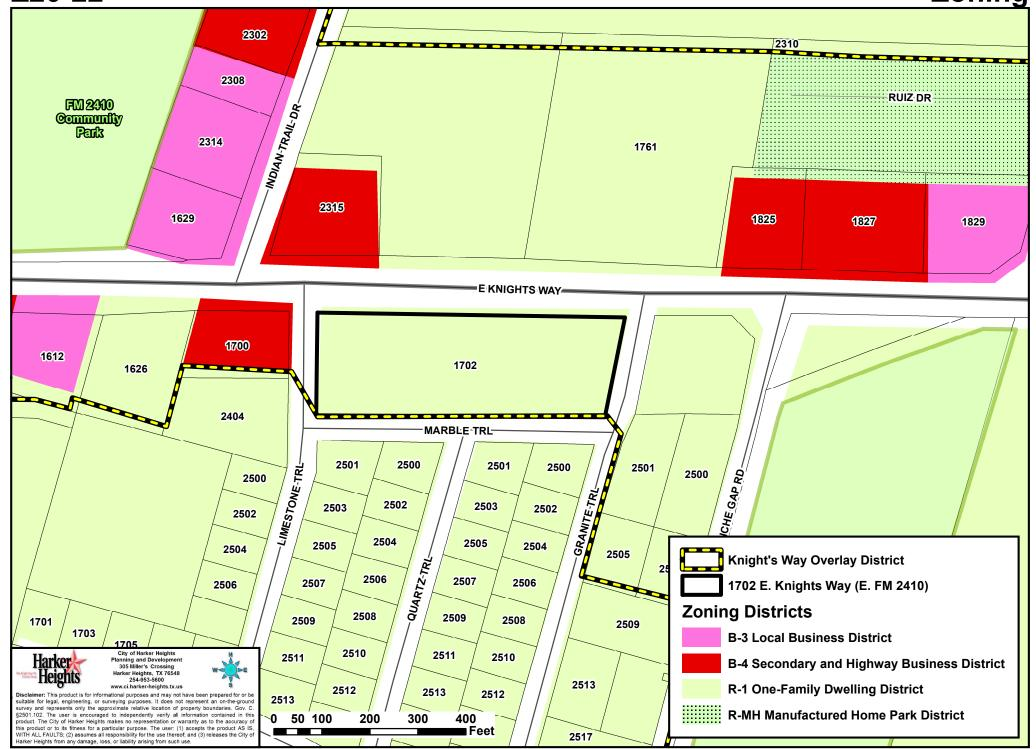
Z20-22 Location



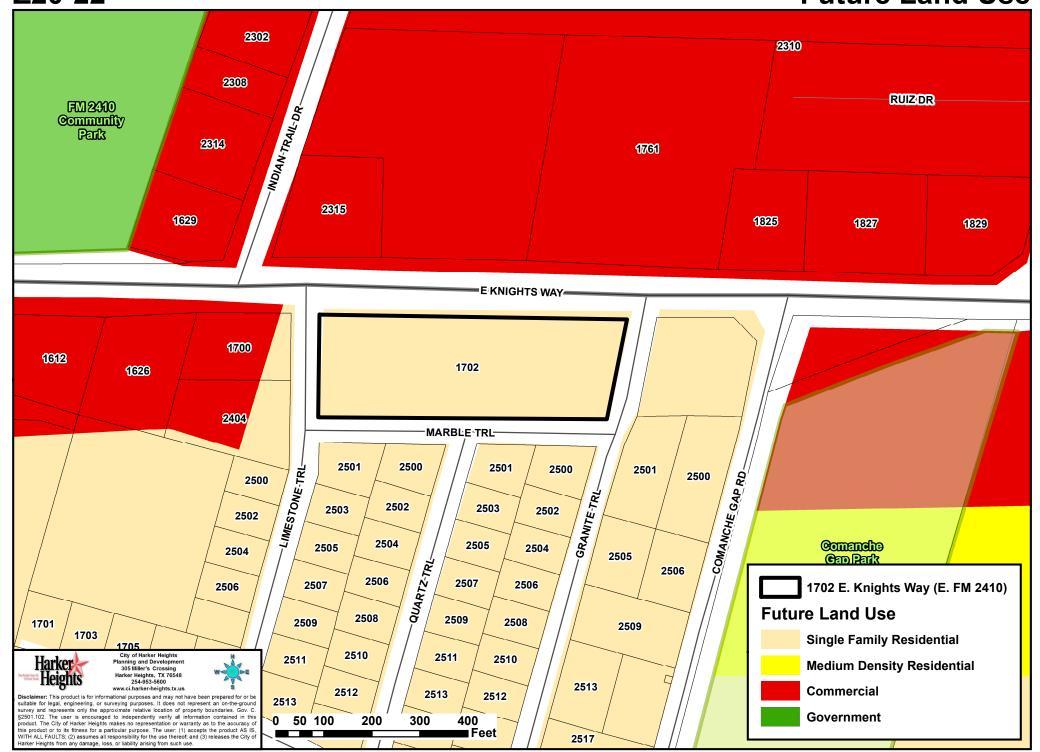
Z20-22 Existing Land Use



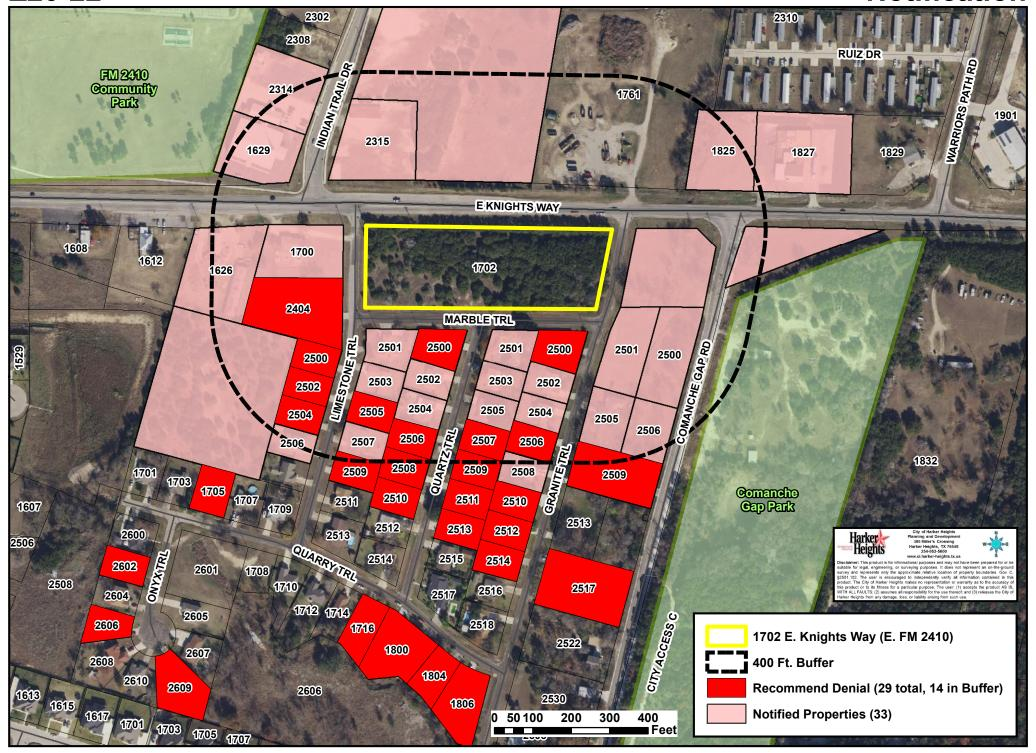
Z20-22 Zoning



Z20-22 Future Land Use



Z20-22 Notification



TO: City of Harker Heights Planning & Development Department
FROM: Robin Batt  2404 Limesfone til  (Address of Your Property that Could Be Impacted by this Request)
RE: An application has been made to consider a rezoning from R-1 (One Family Dwelling District) to B-3 (Local Business District), on property described as Fawn Valley, Block Six (6), Lot One (1), generally located at 1702 E. Knights Way (E. FM 2410), Harker Heights, Bell County, Texas (see attached notification map).
☐ I RECOMMEND APPROVAL OF THE REQUEST
I RECOMMEND DENIAL OF THE REQUEST
Comments:
absolutely not
I built this home in a residental neighborhood.
Robin Batt Printed Name Signature
9-24-2020 Date  Received
SEP 2 4 2020
Planning & Development

TO:	City of Harker Heights Planning & Development Department
FROM:	2509 limestore til HArker Heights TX 76548
Family Dw described as 1702 E. Kn (see attached I REC)  Comments:  Those  Comments	(Address of Your Property that Could Be Impacted by this Request)  lication has been made to consider a rezoning from R-1 (One elling District) to B-3 (Local Business District), on property Fawn Valley, Block Six (6), Lot One (1), generally located at ghts Way (E. FM 2410), Harker Heights, Bell County, Texas notification map).  COMMEND APPROVAL OF THE REQUEST  COMMEND DENIAL OF THE REQUEST
Christophe Printed Nam	Receives
	SEP 2 4 2020 Planning & Development
	ining & pavelobuets

#### **Courtney Peres**

From: Tony Brink <y3n3o3t@yahoo.com>

Sent: Wednesday, September 23, 2020 4:15 PM

**To:** Courtney Peres **Subject:** Rezone Request

Courtney,

Good afternoon, I am contacting you in regards to the current pending application for the rezoning of Fawn Valley, Block Six, Lot One (1702 E. Knights Way) I currently reside at 2507 Quartz Trail, within 400 feet of the rezoning request. I am not the property owner, I have been renting this property for nearly 9 years. That said, I am a citizen of Harker Heights, I vote in Harker Heights and am vested in this community. I nearly purchased 2501 Quartz Trail on two separate occasions, but decided against it because 1702 E. Knights Way is directly adjacent to this property, and rezoning of this lot (attempted at least one other time since I have lived here) would severely affect the appeal of the property. I imagined a car wash 30 feet from the front door, with music blaring as people detailed their cars. Quite unappealing, I think most would agree.

Please consider this my official objection to the rezoning. There are many undeveloped business-zoned lots along Knights Way and during the pandemic development has slowed even more. I see no purpose nor benefit to rezoning this property at this time. Rezoning this lot to business would negatively affect everyone in this area as it would increase traffic and noise pollution.

Thank you for your consideration,

Anthony Brink

TO:	City of Harker Heights Planning & Development Department	٠
FROM:	AAA TX 76548  (Address of Your Property that Could Be Impacted by this Request)	
Family D described 1702 E. K	ellication has been made to consider a rezoning from R-1 (Or relling District) to B-3 (Local Business District), on property a Fawn Valley, Block Six (6), Lot One (1), generally located eights Way (E. FM 2410), Harker Heights, Bell County, Texad notification map).	at
□ IRE	COMMEND APPROVAL OF THE REQUEST	
I RI	COMMEND DENIAL OF THE REQUEST	-
Comments We (	and pred a shappy enter 55H. Shen there are planty 51,11 not Full.	
		-
Nola"	run Si	
Printed Na	ne Signature	
90 Date	1/2	

#### **Courtney Peres**

From: Samantha Cantu <readingred13@gmail.com>

Sent: Tuesday, September 22, 2020 6:04 PM

**To:** Courtney Peres

**Subject:** Fwd: Parcel #71407 Rezoning

Ms. Perez,

To follow up with our discussion this morning, I wanted to give you a list of reasons as to why I believe that creating a commercial property in front of our neighborhood at the above-mentioned parcel ID, is a very bad idea. Please see the below:

- We have very basic, almost poor drainage within the neighborhood as it is. The trees in front of our neighborhood catch a lot of the water that rolls down hill into our neighborhood, and keeps our yards from flooding. If we remove those trees not only will it will mess up our drainage flow, causing us to invest money into fixing our yards, fixing the ensuing flooding problems. It could damage foundations, concrete, etc.
- The local wildlife have made a home within that copse of trees. We have several families of deer and a plethora of small wildlife that live there.
- The privacy that those trees a lot our neighborhood, keep people from wandering into the neighborhood, helps to keep crime low. It maintains a family-friendly atmosphere. We have children who walk around up there all the time playing in the street, it's a very family-oriented neighborhood. If it becomes developed into commercial property, then I'm afraid that the kids won't have anywhere to play with the ensuing traffic.
- Turning out of the neighborhood is a a bit difficult in the mornings as it is. We already have several commercial properties right around the neighborhood, that cause traffic, as well as just 825 traffic. If we add another commercial property, it will cause a severe clog at each end of the neighborhood.

Lastly, as I mentioned this morning, my husband and I purchased that property a little over two years ago, because of the trees and how quiet the neighborhood was. We fell in love with our house and with the neighborhood because of the privacy it allows us, everything is conveniently located around us but nothing is that close to us. If it becomes commercial and the land gets developed, we will be moving. We chose to stay and live in Harker Heights because of how much we loved our house and the neighborhood. We really don't want to see it developed. There are also so many of our neighbors have been there since the beginning of the neighborhood in 1986, and they don't want to move. But if it becomes commercial there's going to be so much more noise the whole dynamic of the neighborhood will change, and they don't want to stay there and live there anymore.

I hope that you all seriously consider our neighborhoods request to oppose any development, and the commercial rezoning for that area. Please don't hesitate to reach out to me at my contact information below at anytime. Thank you!

Kind Regards, Samantha Cantu 804 - 616 - 7638 ----- Forwarded message -----

From: Samantha Cantu < readingred13@gmail.com>

Date: Tue, Sep 22, 2020, 8:29 AM Subject: Parcel #71407 Rezoning To: <<u>CPeres@harkerheights.gov</u>>

#### Good Morning,

I am a resident in Fawn Valley Subdivision, off Quartz Trail. I was informed last night about a rezoning request for commercial property in the front of the sibdivision along FM 2410.

I am STRONGLY against this, as well as my neighbors. We do not want to have the area developed or rezoned. We would like to speak with someone about this.

There are numerous reasons as to why we are opposed to this, and I would be happy to discuss this with you, or submit a formal request via email or phone call.

Please contact me at your earliest convenience via email or phone at 804-616-7638 to discuss our options please. Thank you!

Kind Regards, Samantha Cantu

TO:	City of Harker Heights Planning & Development Dep	artmont
	Tammy Caw	thorne
FROM:	2500 Giranite	Trail
	Harker Heights (Address of Your Property Hat Could	
Family Deduction described at 1702 E. K	oplication has been made to consident welling District) to B-3 (Local But as Fawn Valley, Block Six (6), Lot Linights Way (E. FM 2410), Harker ed notification map).	One (1), generally located at
□ I RE	ECOMMEND APPROVAL OF TE	HE REQUEST
X I RE	ECOMMEND DENIAL OF THE F	REQUEST
Comments	: 11.	
my .	Samily if the	is is
appr	and. O	
	Section Control of the Control of th	
Tamo	au Canthorne	Munaman Can Alama
Printed Na	my Cawthorne C	anature Sunthoine
1007	tomber 21 2020	
Date	tember 21, 2020	Received
		SEP 2 1 2020
		Planning & Development

Γ	O: City of Harker Heights Planning & Development Department		
F	FROM: LEON CHARPENTIER		
	(Address of Your Property that Could Be Impacted by this Request)		
d d	RE: An application has been made to consider a rezoning from R-1 (One Family Dwelling District) to B-3 (Local Business District), on property described as Fawn Valley, Block Six (6), Lot One (1), generally located at 1702 E. Knights Way (E. FM 2410), Harker Heights, Bell County, Texas (see attached notification map).		
	☐ I RECOMMEND APPROVAL OF THE REQUEST		
	I RECOMMEND DENIAL OF THE REQUEST		
(	Comments: PLEACE SES		
	ATTACHED		
:-			
£-			
X <del>.</del>			
_	EON Charpenties C		
F	rinted Name Signature		
_	9-23-2020		
I	Date		

This is in reference to the zoning request R1 to B3 at 1702 East Knights Way.

My name is Leon Charpentier a 50 year resident of Harker Heights 28 year employee of the city of Harker Heights.

#### REZONING

I live at 1800 Quarry trail. Where I have lived for the last 25 years my house is at the very end of Quartz Trail if you drive down Quartz from the proposed zoning Quartz ends in my driveway. My first issue is drainage flooding this area has been designated as a floodway many years ago. When we get some where around 3 inches an hour on wet ground water rushes down Quartz Trail into my driveway I have to leave my garage door closed to stop my house from flooding, the addition of that several acres of pavement cannot be handled by this subdivision. I have nearly 40 years experience in going to Harker Heights city Council meetings during several hundred zoning changes sometimes over zoning changes caused flooding where the city was sued please don't make this another one. There sure is not enough room in a small plot of land to put a detention pond.

The next my second issue is the proposed widening of FM 2410 with a 25 foot setback on the highway and a 25 foot on Marble trail will narrow up that lot tremendously. There is no doubt that FM 2410 will be widened the next few years recently with the opening of the middle school on Warriors path and in a few years the plan to build an Elementary school nearly across from the middle school the traffic will be great the widening of 2410 will hamper any build this person wants to make. I believe that the city of Harker Heights and Tex.Dot should go together to purchase that property stop the possibility of condemning that property in the future for widening FM 2410.

The third thing is that an I have heard this statement hundreds of times at city Council meetings (that is why I moved in this neighborhood because there is no through traffic and it's very quiet) and the proposal to put a strip mall on that property would ruin the effect of this great neighborhood. One thing else about this neighborhood I was a part of the administration when this area was

annexed the waterlines in the sewer lines are not up to Harker Heights standards also the roads in this subdivision are not anywhere near the standard that Harker Heights requires today it will not take all the extra traffic that this zoning proposal would cause. We already see extra traffic due to people thinking there is lake access down these roads at one time there were signs saying NO LAKE ACCESS at the beginning of Limestone Trail over the years it has disappeared.

The fourth item would be the extra load that it would put on the Lift Station in our neighborhood it was enlarged to accommodate the Greenacres subdivision which is now full.

For these reasons and many more I am very much opposed to this zoning change Please Vote for DENIAL of this request for rezoning.

Thank you. Leon Charpentier

TO:	City of Harker Heights Planning & Development Department
FROM:	Kristing Dillon  2509 All Oxto TVI.  (Address of Your Property that Could Be Impacted by this Request)
Family Dodescribed at 1702 E. K	oplication has been made to consider a rezoning from R-1 (One welling District) to B-3 (Local Business District), on property as Fawn Valley, Block Six (6), Lot One (1), generally located at nights Way (E. FM 2410), Harker Heights, Bell County, Texas ed notification map).
4	COMMEND APPROVAL OF THE REQUEST
Comments	:
St	l Attached
	Dillon (Brotting Dillon)
Printed Nar	$\frac{2}{2}$ $\frac{2}{2}$ Signature
Date	

Traffic Concerns- This area already has major traffic concerns created by Indian Trail Road, the Recycling Center, Comanche Gap Road/Dana Peak Park and the new Nolan Middle School. 2410 cannot handle any more impacts that new businesses would create. In the 50 mph zone, there have already been numerous accidents when cars are stopped to turn left (if heading west bound on 2410) onto Comanche Gap Road and Fawn Valley. There is no middle turn lane. There is additional school bus traffic with the new middle school. At several times during the day, attempting to turn out of Fawn Valley is dangerous. The City of Harker Heights will be turning Dana Peak Park into a city park. This will increase traffic even more in our area.

<u>Drainage-</u> Our neighborhood is downhill from most of the City. The rain water drains towards our homes. Being that we do not have storm sewers, we rely on drainage that runs through our front yards and under our driveway aprons with metal drainage tubes. Our yards get saturated in heavy rains. The yards on Granite Trail already flood during heavy rains. We have been awoken by Harker Heights Police Department regarding flooding concerns in the middle of the night as our address on Quartz has been confused with Granite. At this time, the land which the applicant wishes to rezone is higher than the streets. Should the applicant change the grading of the land and replace the natural landscape with concrete, our yards will flood.

Neighborhood Roads- Limestone, Marble, Quarry, Quartz and Granite are older streets. We do not have sidewalks. The edges of the road which meets the grass are beginning to wear, sink, chip and wash away. Being that the land may be used for businesses that utilize trucks tractor trailers and other commercial vehicles for deliveries, our streets will further deteriorate from larger commercial vehicles/trucks attempting to turn into proposed commercial buildings. Additionally, due to the streets being narrow trucks and other commercial vehicles will have a difficult time maneuvering their way into our neighborhood should they need to access the rear of any structure that may be built there in the future.

<u>Quiet Enjoyment-</u> Many of us enjoy the low traffic and to able to exercise, walk our dogs and spend time with our children and families by walking around our neighborhood. Our children currently are able to ride bikes and play sports in the streets due to the limited amount of traffic. We who live here are aware that children play outside, and therefore, we drive with caution. We do not want to see our children injured. In connection with school aged children, we have one bus stop in the neighborhood. It is on Quarry and Quartz. Children need to walk from all over our neighborhood to this bus stop. Should this area be zoned for business use, additional traffic and unknown people in and around the area puts our children at risk.

Noise, Light, Safety and Pests- Homes in the direct vicinity of whatever is built on this lot will be in close proximity to any structures constructed on this property. Any accessory lighting will be in close proximity to homes and will illuminate through their windows making life uncomfortable for residents. We also fear the noise that may be generated from any businesses

which may be constructed. As it is now, we listen to the sounds from the heavy machinery at the recycling center. We also deal with noise from Sean's Pub and The Shack Caribbean Restaurant on 2410. These venues host outdoor music festivals at various times during the year and it literally sounds as if it is our backyard. We would appreciate to not have to listen to anymore noise created by new businesses.

As to safety, our neighborhood is rarely affected by crime. We take pride in our neighborhood and look after one another. We worry about how businesses would affect our safety.

As to pests, if food establishments are built on that lot, our neighborhood would be exposed to rats, mice, raccoons, etc. This represents a health hazard to us the homeowners.

<u>Empty Storefronts-</u> Currently Harker Heights has many empty storefronts along 2410. Do we need more structures to sit empty while the owner is waiting for tenants?

In conclusion, many of us have lived in this neighborhood for years. Most of us are permanent residents of Harker Heights. Several of my neighbors are original homeowners from when our homes were constructed in the 1980's. We enjoy living here. We want to stay here. We do not want our lives and safety ruined because a developer has determined that he thinks this land should be business.

I ask that the Harker Heights Planning and Zoning Board along with the City Council deny this application to rezone.

Thank you for your time.

#### **Courtney Peres**

From: Pat Dillon <pat.dillon1220@gmail.com>
Sent: Wednesday, September 23, 2020 11:39 PM

**To:** Courtney Peres **Subject:** Rezoning

Ms. Peres,

I own the property at 2509 Quartz Trail and received a notice to change zoning on property on Marble Trail from R1 to B3. Fawn Valley is a very quiet, family-oriented neighborhood established over thirty years ago, and I believe this change would affect this development detrimentally.

If a business such as a restaurant is built on the property, increased traffic, noise and light pollution, truck traffic, and possible pest problems would impact the neighborhood.

Therefore, I oppose changing the zoning from R1 to B3.

Patricia Dillon

TO:	City of Harker Heights	
	Planning & Development Department	
FROM:	2505 Limestone Ir,	
	(Address of Your Property that Could Be Impacted by this Request)	
RE: An applie	cation has been made to consider a rezoning from R-1 (One	
37	ing District) to B-3 (Local Business District), on property	
A STATE OF THE PARTY OF THE PAR	awn Valley, Block Six (6), Lot One (1), generally located at	
100	nts Way (E. FM 2410), Harker Heights, Bell County, Texas	
(see attached i	otification map).	
☐ I RECO	MMEND APPROVAL OF THE REQUEST	
I RECO	MMEND DENIAL OF THE REQUEST	
Comments:		
	re lived here 16 years, moved in this	,
	case of the privacy of safety for my childrene	
Reconing	that property would bring people	
Through	courreighborhoodure do not known	
excit to	There a We walk over children & Our PCIS	
Thru th	e neighborhood as well as the Children	
ride	their bikes thru the naghbarhood, place	il
do not i	ezone that property to Be 3 business Distri	4
tor me	sately of our families of our children,	
> 1	$\Delta \Omega$ $\Delta L$ $\Delta L$	
Debra	A Dugger Deleg a Digger	
Printed Name	Signature	
alse		
9/24   Date	Received	
Date	neceived	
	SEP 2 4 2020	

**Planning & Development** 

TO:	City of Harker Heights Planning & Development Department
FROM:	2506 Granite Trl  Harker Heights, TX 76548  (Address of Your Property that Could Be Impacted by this Request)
Family Dodescribed a 1702 E. K (see attach	plication has been made to consider a rezoning from R-1 (One velling District) to B-3 (Local Business District), on property is Fawn Valley, Block Six (6), Lot One (1), generally located at nights Way (E. FM 2410), Harker Heights, Bell County, Texas and notification map).  COMMEND APPROVAL OF THE REQUEST
//	COMMEND DENIAL OF THE REQUEST
Lee / Printed Na	Ferguson Jr Regardente Signature
18 Sep Date	ot 2020
	Received
	053 0 2 2020

SEP 2 3 2020

**Planning & Development** 

 From:
 Barbara Newman

 To:
 Tiffany Dake

 Cc:
 Brad; bellaangel808

Subject: City of Harker Heights Planning & Development Department - Rezoning Fawn Valley, Block Six Lot One 1702 E.

Knights Way (E. FM 2410) Harker Heights, Bell County, TX

Date: Thursday, September 24, 2020 2:42:09 PM

RE: An application has been made to consider a rezoning from R-1 (one Family Dwelling District) to B-3 (Local Business District), on property described as **Fawn Valley, Block Six** (6), Lot One (1), generally located at 1702 E. Knights Way (E. FM 2410), Harker Heights, Bell County, Texas

#### I RECOMMEND DENIAL OF THE REQUEST

#### Comments:

I have lived in Fawn Valley on Granite Trail for 8 years. I love this neighborhood. This neighborhood caught my attention in particular because it's not a "normal" crowded, packed, busy neighborhood as most are. It is also somewhat "secluded" and small enough that we all still possess the "be good to your neighbor" way of life that was frequently practiced and an honored tradition of our parents and theirs before them. I now have 3 small children and it was important to me when I found our home that we live somewhere safe for them and live in a place they could be proud of, where people take care of their homes, their yards, wave when you pass and you just feel good about living here.

This neighborhood has no sidewalks (which we actually like). But, it does cause our children to have to ride bikes, walk or jog in the street. Right now, there is minimal traffic on our street, so they are relatively safe. Of course, we never allow them in the street without us being right there with them and we've taught them bike safety, etc. It is however, the only place they really have to play. Neighbors also jog, walk their dogs, etc. on the street.

: Rezoning subject lot would put more traffic on this street in particular since it's the main one next to the proposed rezoning lot, with people turning around, trying to find out where they are or leaving the store and just going down or street to see what's there. This added traffic is going to make our street unsafe for our children to play.

Already now, whatever extra traffic is on our street is because there are alot of people that turn on this street thinking it's the street access to the lake. They invariably turn here instead of going one street further onto Comanche Gap to get to Dana Peak Park.

Currently, when we are driving east on 2410, or turn right to our street, which is directly across from the transfer station, there have been several times that we've almost been rearended because traffic moves so fast on 2410, people don't want to slow down to give you time to turn. There is no turn lane on 2410 in this rezoning area, so those people going east or west, have to stop and wait for us to turn into the transfer station or onto our street. It is also almost impossible some mornings or in the afternoon when work/school traffic is out to be able to turn left or right onto or from 2410 because of the amount of traffic on 2410. We have also endured extra traffic now with the opening of the new Nolan Middle school. It's almost impossible to get in or out of our neighborhood now.

; Rezoning subject lot will only make traffic worse, back up traffic for anyone turning onto or from 2410, making it even more unsafe for those of us that live here just trying to

get to work/school or home. A commercial business right there is going to be right in the actual vicinity of the transfer station traffic, traffic from our street exiting or entering onto or from 2410, traffic from the new Nolan Middle School and traffic going to or coming from Dana Peak Park or the residential area on Comanche Gap. You will have people coming/leaving the transfer station, coming/leaving Granite trail, coming/leaving the rezoned commercial business and the people coming/leaving Comanche Gap and now the added Nolan Middle School traffic on top of a new business in that same cluster of traffic.

During the spring/summer months, when Sean's Pub is/was open, we have to endure the extra noise from the bands that play there, the many motorcycle engine noises as they leave during the night hours. It gets loud and the additional traffic from that business already creates unsafe crossing onto or from 2410.

: Rezoning subject lot and adding additional traffic to this commercial establishment is only going to add to the noise and traffic and people leaving and coming in all directions as mentioned in the above paragraph.

Street drainage on this road can be hazardous depending on how much rain we have. SInce I've lived here, there have been 2 occasions that I had to get sandbags from the City of Harker Heights due to flooding in my yard and major damage due to flooding to the house across the street (2509 Granite Trail). Water was running through their entire yard and into their house like a river and caused several thousands of dollars of damage to their home.

: Rezoning subject lot will result in removing the current dirt and trees that slow down some of that excess drainage now and help absorb some of that water. A commercial business will have concrete parking lot and removing that protective ground will make our neighborhood more susceptible to severe flooding.

There are plenty of empty lots up and down 2410 that are not in such a congested area or this close to a quiet, residential, safe neighborhood that I'm sure can be rezoned without affecting any of the residents.

Brad Garrison Resident/Owner 2510 Granite Trail Harker Heights, TX 76548 September 24, 2020, 2:42 PM

7	ro:	City of Harker Heights Planning & Development Department
F	ROM:	MANUEL & KIM GRANADU
		(Address of Your Property that Could Be Impacted by this Request)
d d	<b>Family Dwell</b> escribed as F 702 E. Knigl	cation has been made to consider a rezoning from R-1 (One ing District) to B-3 (Local Business District), on property awn Valley, Block Six (6), Lot One (1), generally located at at May (E. FM 2410), Harker Heights, Bell County, Texas notification map).
١.		MMEND APPROVAL OF THE REQUEST  MMEND DENIAL OF THE REQUEST
	in training to the safe of Also, flooding we	fic through our neighborhood. There hrough truffic now. It is a relatively area for children, we are concerned about possible ing due to improper drainage, moved into this area in years ago eit is a safe and quiet neighborhood.  pe to keep it that way.
$\frac{1}{P}$	ANDEL rinted Name	A. GRANADO Signature
D	24 SEW 2 Pate	.020

TO:	City of Harker Heights Planning & Development Department
FROM:	Doris Harris  2506 Quartz Trail (Address of Your Property that Could Be Impacted by this Request)
Family Dy described a 1702 E. K.	plication has been made to consider a rezoning from R-1 (One velling District) to B-3 (Local Business District), on property as Fawn Valley, Block Six (6). Lot One (1), generally located at nights Way (E. FM 2410), Harker Heights, Bell County, Texas ed notification map).
□ I RE	COMMEND APPROVAL OF THE REQUEST
₩ I RE	COMMEND DENIAL OF THE REQUEST
ment to pro	I'm very concerned about develop of this property. This serves currently tech the neighborhood from excess noise as well as reducing visibility neighborhood from FM 24+0. Depend- n what is put there I believe is a potential of bringing in crime ell as unwanted traffic.  Thankyou.
Doris Printed Nar	
9-23 Date	Received
	SEP 2 3 2020
	Planning & Development

TO:	City of Harker Heights	100
	Planning & Development Department	
	0 1 1	
FROM:	Carolyn James	4
	1705 QUARRY TRail	
	(Address of Your Property that Could Be Impacted by this Request)	
Family Dw described a 1702 E. Kr	pplication has been made to consider a rezoning from R-1 welling District) to B-3 (Local Business District), on propase Fawn Valley, Block Six (6), Lot One (1), generally local nights Way (E. FM 2410), Harker Heights, Bell County, and the continuation map).	perty <sub>i</sub> ted at
□ IRE	COMMEND APPROVAL OF THE REQUEST	,
I RE	COMMEND DENIAL OF THE REQUEST	
Comments:		
The	back of my property is a	
14/200	ded area very close to my	
No 000	1 11 00 1 111	
prope	or 49 woon labe effected. Having	er-control-
Course	ercial business' is going to have	a
negeti	we effect on my propostics valu	16 ,
and I neight		ite.
neigh	bood, winging wood of the cises	1
Printed Nan	me Signature Signature	al,
2/2		
9/2	6/2020	
Date/	Receive	C
	SEP 2 4 2020	•
	Planning & Develop	oment

# Planning & Development Received SEP 2 4 2020

TO:

City of Harker Heights

Planning & Development Department

FROM:

Ayesha Lealilee

2504 Limestone Trail

(Address of Your Property that Could Be Impacted by this Request)

RE: An application has been made to consider a rezoning from R-1 (One Family Dwelling District) to B-3 (Local Business District), on property described as Fawn Valley, Block Six (6), Lot One (1), generally located at 1702 E. Knights Way (E. FM 2410), Harker Heights, Bell County, Texas (see attached notification map).

#### I RECOMMEND APPROVAL OF THE REQUEST



I RECOMMEND DENIAL OF THE REQUEST

Comments:

FM 2410/Knights Way is only two lanes in this area and during rush hour times it can be difficult for us to exit onto FM2410/Knights Way as well as contend with those trying to do the same from Indian Trail. Also, how would parking be handled? Slowing down to turn on to limestone trail is already worrisome because those rushing to go further down FMZ410/Knights Way. Adding additional traffic to turn into the current streets or into a parking lot would make traffic conditions worse. Then there's parking and where overflow parking would go. There is no curb and gutter here so street or grass (our yards) parking would be likely. I do not want strangers parking and possibly blocking my path or parking for my family or friends. Parking in the street is also not a (continued

Hyesha lealilee Printed Name

Signature

9/23/2020

good idea here because the streets barely allow for two cars Ito pass each other. Lastly, there are no sidewalks in the neighborhood nor in this side of FM2410/ Knights Way. There are children who walk to the high school, residents who walk to the Community Park and residents who walk the neighborhood itself. Again, the added traffic that a commercial business would bring would no longer make this safe.

Harker Heights Planning & Development September 16, 2020 Z20-22

below)

TO:	City of Harker Heights Planning & Development Department
FROM:	DARRY I LYNCE
	2509 GRANITE TRI. HARKER HGTS IX 765 (Address of Your Property that Could Be Impacted by this Request)
Family Dw described a 1702 E. Kr	plication has been made to consider a rezoning from R-1 (One velling District) to B-3 (Local Business District), on property is Fawn Valley, Block Six (6), Lot One (1), generally located at nights Way (E. FM 2410), Harker Heights, Bell County, Texas ed notification map).
□ I RE	COMMEND APPROVAL OF THE REQUEST
ĭ I RE	COMMEND DENIAL OF THE REQUEST
	PONE THIS LOCATION WOULD INCREASE  RAFFIC INTO OUR NEIGHBORHOOD WITH  SITY OF "WHAT IS HALK HERE?"  EZONING TO BUSINESS WILL INFRINGE ON
The p	RIVACY OF EVRRENT HOME DWNERS.
The V	INVE THAT A BUSINESS WILL DETREASE ALVE OF THE MY (OUR) HOMES.
DARRY I	Lynce Signature Signature
9/12	12020
Date	Received
	SEP 2 3 2020

Planning & Development

	City of Harker Heights  Planning & Development Department
FROM:	Address of Your Property that Could Be Impacted by this Request)
Family Dwelling described as Favor	tion has been made to consider a rezoning from R-1 (One ng District) to B-3 (Local Business District), on property wn Valley, Block Six (6), Lot One (1), generally located at s Way (E. FM 2410), Harker Heights, Bell County, Texas tification map).
☐ I RECOM	MMEND APPROVAL OF THE REQUEST
IRECOM	MEND DENIAL OF THE REQUEST
Comments:	his is a very well
establi	sted neighborhood.
The hee	s block out the hoise
0 241	D. I absoluter recomed
duia	of this request.
Printed Name	Kellips MKellips Signature
$\frac{9-24}{\text{Date}}$	1-2020

TO:

City of Harker Heights

Planning & Development Department

FROM:

2508 QUARTZ TRAIL

HARKER HEIGHTS, TEXAS 76548

(Address of Your Property that Could Be Impacted by this Request)

RE: An application has been made to consider a rezoning from R-1 (One Family Dwelling District) to B-3 (Local Business District), on property described as Fawn Valley, Block Six (6), Lot One (1), generally located at 1702 E. Knights Way (E. FM 2410), Harker Heights, Bell County, Texas (see attached notification map).

☐ I RECOMMEND APPROVAL OF THE REQUEST



I RECOMMEND DENIAL OF THE REQUEST

I RECOMMEND DENIAL OF THIS REQUEST. MY MAIN CONCERN IS THE AMOUNT OF TRAFFIC ON AN ALPEADY CONGESTED AREA. THIS WILL INCREASE THE HAZAKD OF CAR ACCIDENTS. DUR ROADS WILL BECOME MORE DAMAGED WITH THE LISE OF DELIVERY TRUCKS TO THESE BUSINESSES. THIS IS A VERY QUIETAREA AND REZONING INTO A BUSINESS DISTRICT WILL TAKE THAT AWAY, MANY RESIDENTS HERE GO FOR WALKS AND WALK THEIR DOGS, INCREASED TRAFFIC COULD CAUSE POTIENTIAL RISK OF DANGER TO RESIDENTS.

SABINA NISIC

Printed Name

Signature

22-09-20

Date

City of Harker Heights Planning & Development Department	
Michael F. Witti	~4Q
(Address of Your Property that Could Be Impacted by this Request)	5 10
Fawn Valley, Block Six (6), Lot One (1), generally located a ghts Way (E. FM 2410), Harker Heights, Bell County, Texas notification map).	y it
OWNERD DENIAL OF THE REQUEST	
Nitti May for mon	The same of the sa
pignavare /	
pacelyed	
Planning & Development	
	Planning & Development Department  Michael f. Witti  2514 Granite Trail, Harker Haights, 46 (Address of Your Property that Could Be Impacted by this Request) dication has been made to consider a rezoning from R-1 (Oncelling District) to B-3 (Local Business District), on property Fawn Valley, Block Six (6), Lot One (1), generally located a ghts Way (E. FM 2410), Harker Heights, Bell County, Texas notification map).  COMMEND APPROVAL OF THE REQUEST COMMEND DENIAL OF THE REQUEST COMMEND DENIAL OF THE REQUEST COMMEND DENIAL OF THE REQUEST  COMMEND REPORT OF THE REQUEST  COMMEND DENIAL OF THE REQUEST  COMMEND REPORT OF THE REPO

T	O: City of Harker Heights	•
	Planning & Development Department	
FI	ROM: LAWRENCE & LOIS O'KEEFFE	
	(Address of Your Property that Could Be Impacted by this Request)	*
<b>F</b> : de	E: An application has been made to consider a rezoning from R-1 (examily Dwelling District) to B-3 (Local Business District), on propercipe as Fawn Valley, Block Six (6), Lot One (1), generally located 702 E. Knights Way (E. FM 2410), Harker Heights, Bell County, Telegraphic as a stacked notification map).	erty d at
	I RECOMMEND APPROVAL OF THE REQUEST	
×	I RECOMMEND DENIAL OF THE REQUEST	•
12 15 KW W PIC	OMMENTS:  I DO NOT CONSIDER THIS ACTION GOOD OR RESIDENTS LIVING ATACENT TO THE PROPOSED FREA. REASON BEING THE TRAFFIC ON 2416 ALREADY CONGESTED WHICH HAS HIGH TRAFF. OM 7:60 AM TO 9:30 AND THE FROM 3:15 TO 5 HICH DUE IN PART TO THE SCHOOL (HIGH SCHOOL) CKUP AND DROP OF OF STUDENTS AND SEC	SED FIC' SEOPM OLD ONDLY
Pr	WRENCE O'Keeffe AND Leffe inted Name Signature Signature	
	ate	.m
	Received	
	2020	

Planning & Development

TO:	City of Harker Heights
	Planning & Development Department
FROM:	Stephanie Peny  Lace Ony Trail Harlar Heights (Address of Your Property that Could Be Impacted by this Request)
Family Dw described a 1702 E. Kı	lication has been made to consider a rezoning from R-1 (One elling District) to B-3 (Local Business District), on property Fawn Valley, Block Six (6), Lot One (1), generally located at ights Way (E. FM 2410), Harker Heights, Bell County, Texas I notification map).
□ IRE	COMMEND APPROVAL OF THE REQUEST
· E	
I RE	COMMEND DENIAL OF THE REQUEST
Comments:	
	e lived in this neighborhood for over 20 yrs.
There need that	dren grew up in the nurphbrihood.  are other dildren growing up and we skeep this a relidential neighbrihood is safe for our children.
-	
+	
Stephan Printed Nan	e Perry signature
9.24.2	10
Date	
	Received
	SEP 2 4 2020

**Planning & Development** 

#### **Courtney Peres**

From: Sent: To: Subject:	Jesse Reed <jesse_ray2@yahoo.com> Thursday, September 24, 2020 5:24 PM Courtney Peres Response to Harker Heights Re-Zoning Request</jesse_ray2@yahoo.com>
TO: City of Harker Heights Planning & Development D	epartment
FROM: Jesse R. Reed 2502 Limestone Trail Harker Heights, TX 76548	
	n made to consider a rezoning from R-1 (One Family Dwelling District) to B-3 (Local Business bed as Fawn Valley, Block Six (6), Lot One (1), generally located at 1702 E. Knights Way (E. Bell County, Texas.
I recommend approv	val of the request

Comments: As a homeowner in proximity of the proposed re-zoning, I recommend denial of the request. Turning the current vacant lot into a business district will increase traffic, possibly increase crime rate (due to presence of commodities, not due to nature of the business or clientele), and decrease the property value of the existing houses within this area.

Jesse R. Reed 24 September 2020

\_\_X\_\_ I RECOMMEND DENIAL OF THE REQUEST

#### **Courtney Peres**

**From:** riveraroy@gmail.com

Sent: Thursday, September 24, 2020 1:06 AM

**To:** Courtney Peres

**Subject:** Rezoning denial of request

We are writing to oppose the request that may impact the quality of life of our community and safety of our neighborhood for the following reasons:

- The trees on the lot contribute to protect the health of out community, creating a barrier in between the level of dust generated from the recycling center and the location of the houses.
- For many of us, working from home or doing home schooling is a right and a necessity. If a commercial project is developed, all the noise that comes with that and the traffic will affect the life quality in great manner.
- Our residential street is not meant to handle any type of heavy traffic that a commercial development could generate.
- We live right behind this lot. We know clearly that this can affect us directly, more than others but we are asking as a whole, to help us prevent this development and not affect our community.

Giselle Mena 512-956-3652 gisi7@yahoo.com

Roy Rivera 939-241-6364 riveraroy@gmail.com

2500 Quartz Tr Harker Heights, TX 76548

TO:	City of Harker Heights Planning & Development Department	
FROM:	2009 Onyx Trail 76548 (Address of Your Property that Could Be Impacted by this Request)	The same of the sa
Family Dy described a 1702 E. K	pplication has been made to consider a rezoning from R-1 (One welling District) to B-3 (Local Business District), on property as Fawn Valley, Block Six (6), Lot One (1), generally located a nights Way (E. FM 2410), Harker Heights, Bell County, Texas ed notification map).	t
\	COMMEND APPROVAL OF THE REQUEST	
j≰ i ke	COMMEND DENIAL OF THE REQUEST	4
Comments		
Jona Hhan Printed Nar	Schaefer Signature	
9-24-2 Date	_D	

TO:	City of Harker Heights
	Planning & Development Department
FROM:	2506 Quartz Trail
	(Address of Your Property that Could Be Impacted by this Request)
Family Dwe described as 1702 E. Knig	lication has been made to consider a rezoning from R-1 (One ling District) to B-3 (Local Business District), on property Fawn Valley, Block Six (6), Lot One (1), generally located at ghts Way (E. FM 2410), Harker Heights, Bell County, Texas notification map).
□ IREC	OMMEND APPROVAL OF THE REQUEST
A TREC	OMMEND DENIAL OF THE REQUEST
Comments:	
hemoval	of the trees on the property described ,
above visiblity crime, ar	from unwanted traffic which can lead to dester deterieration of our neighborhood e will loose our Peaceful neighborhood.
Monte	like to have an extension to this!
Process.	Signage was not Placed in a reasonably
Visible	location ter residents affected by this
decision.	I didnot know of this issue until yesterday
afternoon.	This is not a reasonable amont of time.
Mikey Printed Name	Simons Mikey Simons
9-23-20 Date	Received
	SEP 2 4 2020
	Planning & Development

TO:	City of Harker Heights Planning & Development Department
FROM:	2512 Gravite TRail HARKEL HEIGHTS, TX 76548 (Address of Your Property that Could Be Impacted by this Request)
Family Dw described a 1702 E. Kr	plication has been made to consider a rezoning from R-1 (One velling District) to B-3 (Local Business District), on property is Fawn Valley, Block Six (6), Lot One (1), generally located at hights Way (E. FM 2410), Harker Heights, Bell County, Texas d notification map).
I RE	COMMEND APPROVAL OF THE REQUEST  COMMEND DENIAL OF THE REQUEST  S IS A NICE GUILT NEIGHBORD QUID  OULD ALC PREFOR TO KEEP IT That way.
Printed Nan	land wiggs Stephature
Date	Received
	SEP 2 4 2020

Planning & Development

#### Andrew & Amy Valantine 2510 Quartz Trail Harker Heights, TX 76548

City of Harker Heights
Planning and Development Department
Harker Heights, TX 76548

CPeres@harkerheights.gov

RE: Neighboring Rezoning (Fawn Valley)

September 23, 2020

Dear Planning and Development Department:

We are homeowners and happy residents in the Fawn Valley area of Harker Heights and have recently been informed of the rezoning request for the property described as Fawn Valley, Block 6, Lot 1, generally located at 1702 E Knights Way, Harker Heights, Bell County, Texas. We would like to **RECOM-MEND THE DENIAL FOR THIS APPROVAL** for the reasons stated in this letter.

Our first concern is the inability for the streets in our neighborhood to accommodate overflow traffic that would result from the presence of adjacent businesses. Fawn Valley is a small residential community and the streets are designed for this sole purpose. They barely fit two-way traffic, and the design of the roads creates two intersections that already pose safety issues and do not include traffic signals. Additional traffic from businesses would make these intersections unsafe, and overcrowd our already very small streets. Our neighborhood traffic has already increased with the opening of the new middle school on Warrior's Path and if an adjacent business zone was created this would exacerbate the emerging problem and would threaten the safety of the folks living in this child-friendly neighborhood. Having four children of our own, we would like to keep our neighborhood safe.

A second but related concern for our community is the fact that it has no street lights and no sidewalks. Changing the current R-1 zoning to B-3 zoning would create unsafe activity in our neighborhood as we lack adequate space to walk dogs, walk with children, ride bikes and participate in safe and enjoyable residential activities. Criminal activity in a dark neighborhood without street lighting is also a serious concern for this neighborhood. Removing the trees would allow easy access and awareness for additional criminal activity. These factors combined with the presence of a B-3 zone would make criminal threats far more likely and threaten the safety of an attractive family-friendly neighborhood that should remain as such.

Third, is the problem of drainage coming from a business area into the neighborhood. If the area described was changed to concrete, there would be drainage issues that would spill over into our neighborhood. Adequate and satisfactory drainage is already a problem because of our proximity to the lake. Installing more concrete for retail fronts will only worsen this problem for those of us living here who already deal with this issue when it rains.

We are convinced that with the many opportunities already available in Harker Heights for business, this parcel of land is NOT a good fit for B-3 zoning. Please consider this well-established community and its well-being in this zoning decision. Also, consider the financial impact it would have to the city in the long term as things like traffic lights, sidewalks, better drainage, and better equipped streets would ultimately be an expense to the City of Harker Heights.

Thank you for your consideration and service to our home city, Harker Heights.

May Val

With best regards,

Andrew & Amy Valantine

ander Voletie

DUE BACK, SEPTEMBER 24, 2021

THE OWN DESIGNATION AND RESERVE

TO

City of Harker Heights Planning & Development Department

FROM

2511 Quarte Tri

TRECOMMEND APPROVAL OF THE REQUEST

f Address of Your Property that Could be Impacted by the Keeperal.

RE: An application has been made to consider a rezoning from R-1 (One Family Dwelling District) to B-3 (Local Business District), on properly described as Faxin Valley, Block Six (6) Lot One (1), generally located at 1702 E. Knights Way (E. FM 2410s, Harker Heights, Bell Courty, Texas (see attached notification maps).

See	com	ments (pg. 2/seperate
page	Por	ments (pg. 2/seperate details)

Chuncha langueter

Chus ha fassiffeter

I, Chuncha Vanameter, a resident in Fawn Valley, do strongly oppose the commercial rezoning of Block Co, Lot 1 within my neighborhood. I have been aresident here for 20+ years and do not want to develop the property. We moved here for the privacy, and the atmosphere in the neighborhood. I love living her, this is the home I settled with my husband, and this is the last home he lived withe me in. I don't want to more away from my last Mome. Please consider this plear in your decision.

Thank You Chuncha Van Wit

TO:	City of Harker Heigh Planning & Developn		it.	
FROM:	ANN // (Address of Your Property	that Could Be Impacted by this	Request)	•
Family Dwe described as 1702 E. Knig	elling District) to B-3 ( Fawn Valley, Block Six	to consider a rezoning from Local Business District), (6), Lot One (1), generally, Harker Heights, Bell C	, on propert	y it,
_	OMMEND APPROVA			
Comments:				
Trax	ic is alle	ody very		1
enges	ted at th	e entrance	B	
y air	reignburehood	I. with the ne	w sch	00.2
or will	a survert	worse list to ryouan traffic I he hughwre	nunt	in land
4 ()	indurgniff	Signature Signature	JM .	of our saling
9/24/	20			
Date		Re	eceiv	ed

SEP 2 4 2020 ·

Planning & Development

September 16, 2020 .



SEP 2 3 2020

SENT: SEPTEMBER 16, 2020 DUE BACK: SEPTEMBER 24, 2020

#### **Tanning & Development**

TO:

City of Harker Heights

Planning & Development Department

FROM:

2514 Evanite Nau (Address of Your Property that Could Be Impacted by this Request)

RE: An application has been made to consider a rezoning from R-1 (One Family Dwelling District) to B-3 (Local Business District), on property described as Fawn Valley, Block Six (6), Lot One (1), generally located at 1702 E. Knights Way (E. FM 2410), Harker Heights, Bell County, Texas (see attached notification map).

	I RECOMMEND	APPROV	AL OF	THE	REQUEST
M	I DECOMMEND	DENIAL	OF TH	r Dr	OUECT

Our Subdivision is hidden behind
community to remain private - we have very little come and traffic through our
Community which allows Dur Children to Day freely in the Streets front yours. By
the softer and Sanctury of our neighborhood.
Land in crease traffic, all which is adverse
Stan Weinich Signature Signature
September 23, 2020 Date
Rebecca Weirich Debecca Weitich
September 23, 2020



# PLANNING AND ZONING COMMISSION MEMORANDUM

#### P20-14

#### **AGENDA ITEM VII-1**

FROM: THE OFFICE OF THE DIRECTOR OF PLANNING AND DEVELOPMENT

DATE: SEPTEMBER 30, 2020

DISCUSS AND CONSIDER A REQUEST FOR PRELIMINARY PLAT APPROVAL ON PROPERTY DESCRIBED AS A 1.376 ACRES OF LAND, BEING PART OF H.B. LITTLEFIELD SURVEY, ABSTRATCT NO. 55, MORE OR LESS, DESCRIBED IN A RECORD DOCUMENT NUMBER 2019-58768 IN THE REAL PROPERTY RECORDS OF BELL COUNTY, TEXAS, GENERALLY LOCATED AT 1808 PONCA TRACE, HARKER HEIGHTS, TEXAS.

#### **PROJECT DESCRIPTION:**

The applicant, Jerome Gomer, and their representative, Mitchell and Associates, Inc., have submitted an application for preliminary plat approval for approximately 1.376 acres of vacant land along Ponca Trace. This is the third and final phase outlined in the Sapiah Plains development. The Sapiah Plains Phase Three Concept Plan (attached) was approved by Planning and Zoning Commission (P&Z) on September 25, 2019 and by City Council on October 22, 2019. The property is zoned R-MU (Mixed Residential) and the applicant has proposed six (6) duplex lots - a total of 12 dwelling units.

Staff has reviewed the submitted preliminary plat and engineering plans and have made comments to address safety, drainage, water and wastewater utilities and other pertinent requirements to ensure that all developmental regulations stipulated in the City of Harker Heights Code of Ordinances will be adhered to.

#### RECOMMENDATION

The comments provided by Staff have been addressed and the submitted preliminary plat meets the standards and ordinances of the City of Harker Heights, and Staff therefore recommends approval of the Preliminary Plat for Sapiah Plains Phase Three on property described as approximately 1.376 acres of land, being part of H.B. Littlefield Survey, Abstract No. 55, more or less, described in a record document number 2019-58768 in the Real Property Records of Bell County, Texas, generally located at 1808 Ponca Trace, Harker Heights, Bell County, Texas.

#### **ACTION BY THE PLANNING AND ZONING COMMISSION:**

1. Motion to recommend approval/disapproval for a request for preliminary plat approval for Sapiah Plains Phase Three on property described as approximately 1.376 acres of land, being part of H.B. Littlefield Survey, Abstract No. 55, more or less, described in a record document number 2019-58768 in the Real Property

Records of Bell County, Texas, generally located at 1808 Ponca Trace, Harker Heights, Bell County, Texas.

2. Any other action desired.

#### **ATTACHMENTS:**

- 1. Application
- 2. Preliminary Plat
- 3. Concept Plan (Approved: October 22, 2019)
- 4. Location Map
- 5. Staff Comments with Responses (September 18, 2020)



City of Harker Heights

Planning & Development 305 Millers Crossing Harker Heights, TX 76548 Phone: (254) 953-5647 Fax: (254) 953-5666

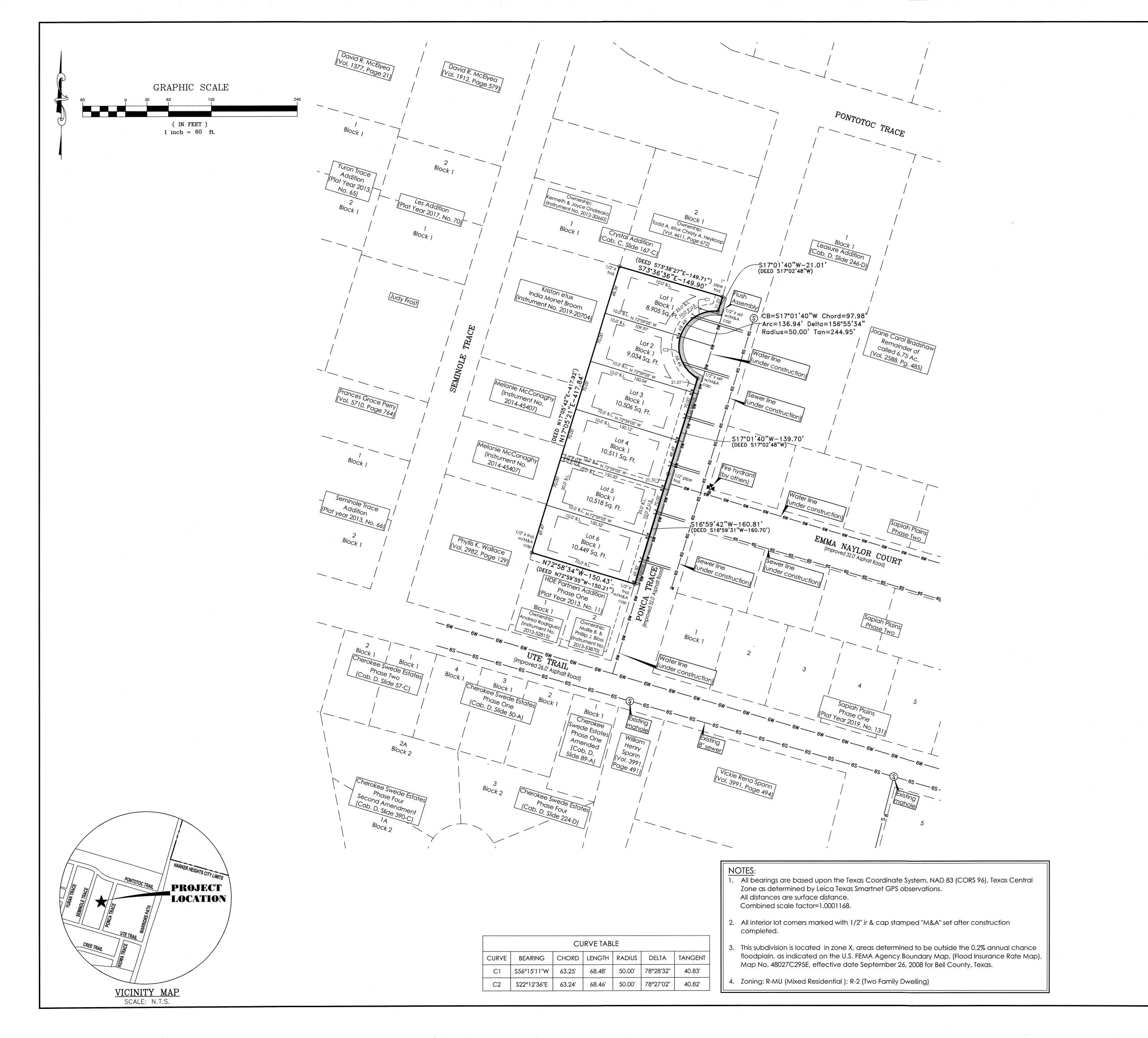
# **Preliminary Plat Application**

\* Requirements - APPLICATION MUST BE FULLY COMPLETED OR WILL NOT BE ACCEPTED\*

This application must be completed returned to the Planning Development Department of the City of Harker Heights, Texas along with the following:

- 1. Pre-Application Meeting with Staff to ensure applicability
- 2. Payment of \$500.00 + \$25/per lot
- 3. Signed Original Field Notes and Dedication Pages
- 4. Paper Plan Submissions: Ten (10) Copies of the Plat and Seven (7) Copies of Preliminary Engineering Drawings
- 5. Electronic Submission of all documents for review delivered to Planning Administrative Assistant

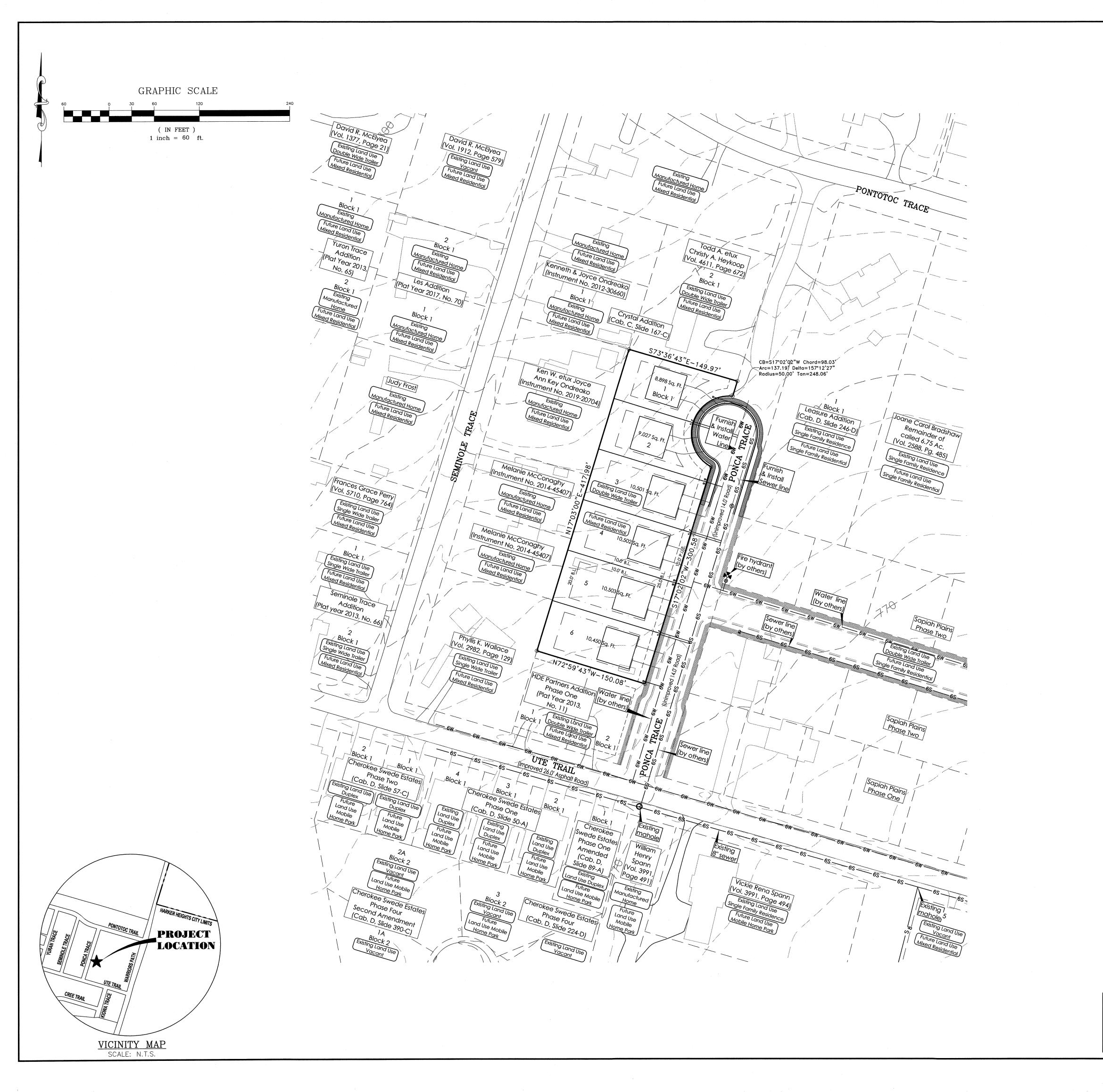
<b>Plat Name:</b> Sapiah Plains Ph	Property Information: Plat Name: Sapiah Plains Phase Three		Submitted: Sep 2, 2020
		Proposed Units: 6	Acreage: 1.376
Existing Land Use: Vacar	nt/Agriculture	Proposed Land Use: Duplex	
	ocation: 1808 Ponca Trace, Harker H	Heights, TX 76548	
Public Infrastructure Propo	osed with Subdivision: Water	Wastewater Streets (in	ncluding Private) Stormwater
Owner Information & A	Authorization:		
Property Owner: Jerome	e Gomer		
Address: 1524 Indian Ti	rail, Harker Heights, TX 76548		
Phone:		E-Mail:	
<b>Developer:</b> Same as Abo	ove		
Address:			
	Mitchell & Associates, Inc.		
Engineer/Surveyor:			
Engineer/Surveyor: Address: 102 N. College	Mitchell & Associates, Inc.		ic.net
Engineer/Surveyor: Address: 102 N. College	Mitchell & Associates, Inc. e/P.O. Box 1088 Killeen, TX 76540		
Engineer/Surveyor:  Address: 102 N. College Phone: 254-634-5541	Mitchell & Associates, Inc. e/P.O. Box 1088 Killeen, TX 76540  OWING:		
Engineer/Surveyor:  Address: 102 N. College Phone: 254-634-5541  CHECK ONE OF THE FOLL    I will represent the approximation of the process o	Mitchell & Associates, Inc. e/P.O. Box 1088 Killeen, TX 76540  OWING: oplication myself.		c.net
Engineer/Surveyor:  Address: 102 N. College Phone: 254-634-5541  CHECK ONE OF THE FOLL  I will represent the appropriate Interest the submittal, processing  The property owner and Council Meei	Mitchell & Associates, Inc.  e/P.O. Box 1088 Killeen, TX 76540  OWING:  oplication myself.  ASSOCIATES  g, representation, and/or presentative  tings at which their plan or plat is on	E-Mail: jkriegel@mitchellir name of project representative) to a tion of this development application	ct in the capacity as my agent for Zoning Commission Meetings and City
Engineer/Surveyor:  Address: 102 N. College Phone: 254-634-5541  CHECK ONE OF THE FOLL  I will represent the appropriate Interest the submittal, processing  The property owner and Council Meei	Mitchell & Associates, Inc.  e/P.O. Box 1088 Killeen, TX 76540  OWING:  oplication myself.  ASSOCIATES  g, representation, and/or presentative  tings at which their plan or plat is on	E-Mail: jkriegel@mitchelling  name of project representative) to a consider the second street of the second	ct in the capacity as my agent for Zoning Commission Meetings and City
Engineer/Surveyor:  Address: 102 N. College Phone: 254-634-5541  CHECK ONE OF THE FOLL  I will represent the appropriate Interest the submittal, processing  The property owner and Council Meeting authority.	Mitchell & Associates, Inc.  e/P.O. Box 1088 Killeen, TX 76540  COWING:  coplication myself.  Cyrepresentation, and/or presentation and/or their authorized representative to appear during the control of the control o	E-Mail: jkriegel@mitchelling  name of project representative) to a consider the second street of the second	ct in the capacity as my agent for Zoning Commission Meetings and City failure of the developer or their awal of the plat or plan.
Engineer/Surveyor:  Address: 102 N. College Phone: 254-634-5541  CHECK ONE OF THE FOLL  I will represent the appropriate of the property owner and Council Meet authors  OWNER SIGNATURE:  SWORN AND SUBSCRIE	Mitchell & Associates, Inc.  e/P.O. Box 1088 Killeen, TX 76540  COWING:  coplication myself.	E-Mail: jkriegel@mitchelling  Iname of project representative) to a cion of this development application are must be present at all Planning and another agenda for discussion or action. Fing a meeting may be deemed a withdree DAY OF September, 20 20	ct in the capacity as my agent for Zoning Commission Meetings and City failure of the developer or their awal of the plat or plan.
Engineer/Surveyor:  Address: 102 N. College Phone: 254-634-5541  CHECK ONE OF THE FOLL  I will represent the appropriate of the property owner and Council Meet authors  OWNER SIGNATURE:  SWORN AND SUBSCRIE	Mitchell & Associates, Inc.  e/P.O. Box 1088 Killeen, TX 76540  COWING:  coplication myself.	E-Mail: jkriegel@mitchellir name of project representative) to a tion of this development application we must be present at all Planning and the agenda for discussion or action. If the g a meeting may be deemed a withdr	ct in the capacity as my agent for Zoning Commission Meetings and City failure of the developer or their awal of the plat or plan.



SAPIAH PLAINS
PHASE THREE
R HEIGHTS, BELL COUNTY, 1

PLAT

**PRELIMINARY** 



CONCEPT

PROPERTY OWNER:

P.O. Box 2392

P.O. Box 1088

Killeen, TX 76540

CP Summit Group, L.P.

Harker Heights, TX 76548

SURVEYOR/ENGINEER:

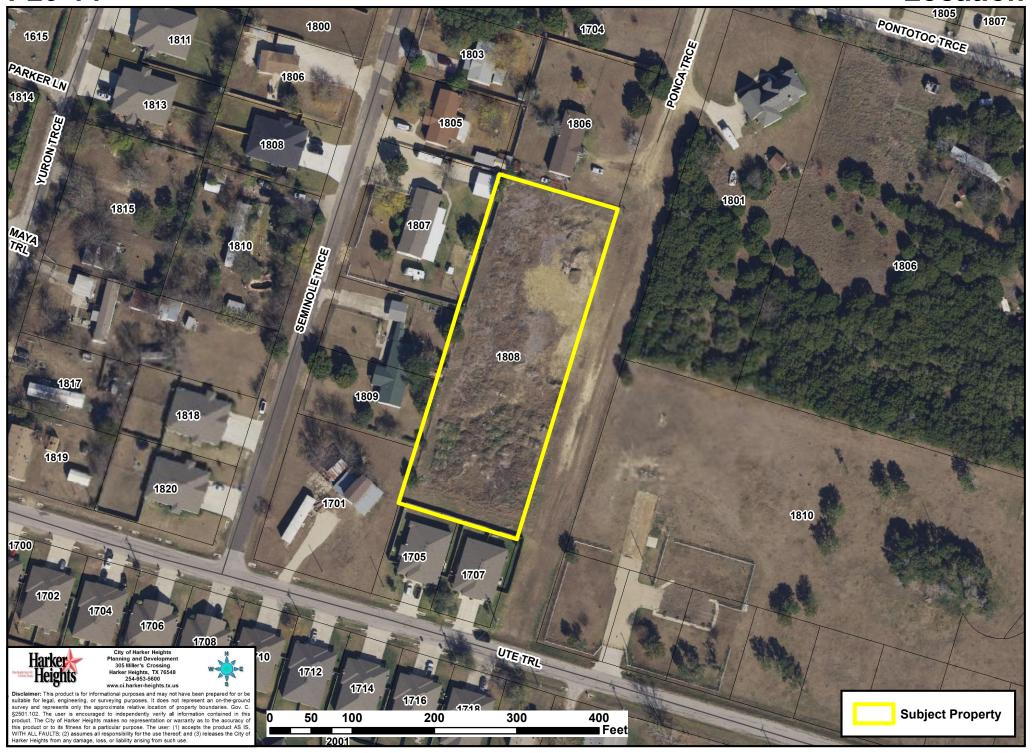
Mitchell & Associates, Inc.

NOTES:

Existing Land Use: Vacant
Zoning: R-MU Mixed Use Residential

Proposed Land Use: R-2 Duplex Residential (6 Lots)

P20-14 Location



### SAPIAH PLAINS PHASE THREE

#### P20-14 Preliminary Plat – Sapiah Plains Phase Three

Plat Distributed to HH Staff: September 02, 2020 Comments Returned to Michelle & Associates: September 15, 2020

Response: September 18, 2020

#### **Planning & Development**

**1.** JM - Please verify cul-de-sac radius; a "P" shaped cul-de-sac must have an equivalent turn area as a 100' diameter standard cul-de-sac.

The cul-de-sac has been designed in accordance with § 154.37(D)7. Providing a 100 foot right-of-way diameter.

2. JM - Please add the size and material for the proposed streets, both Ponca Trace and Emma Naylor Court.

Size and material of Ponca Trace & Emma Naylor Court have been provided.

- **3.** JM Please show the proposed sidewalks.
  - Proposed sidewalks have been provided.
- **4.** Please revise plat note #4 to "Zoning: R-MU (Mixed Residential); Duplex (R-2)." Note #4 has been revised.
- **5.** Shift "Project Location" star to the western side of Ponca Trace to more accurately depict the site location.

Project location star has been updated.

#### **Public Works**

- 1. The applicant shall amend the illustrated water line along Ponca Trace to include a flush assembly at the north end of the main. Location of the flush assembly shall be such that it is located outside of the paved roadway surface.
  - Location of the proposed flush assembly has been provided.
- 2. Since this is a stand-alone application, the applicant shall provide a copy of the drainage analysis.
  - The subdivision plans for Sapiah Plains, Ph 2 accounted for the anticipated development of Ph 3 and are included for review.
- 3. The applicant illustrates and existing manhole and sewer line just east of Lot 6, Block 1 that runs south to Ute Trail. According to City records there is a cleanout at the illustrated manhole location and there is no line running south. Applicant shall amend sheet P1 accordingly.
  - The sewer line has been updated.
- 4. The applicant has identified the water and sewer lines within both this subdivision and Sapiah Plains Phase 2 as existing. Said lines are currently under construction and have not been accepted by the City to date. Applicant shall amend the annotation accordingly.

  Water & sewer line annotations have been updated.

#### **Consulting Engineer, Otto Wiederhold**

#### Fire Marshal, Brad Alley

Please ensure the Cul-de-sac meets city size requirements
 The cul-de-sac has been designed in accordance with § 154.37(D)7. Providing a 100 foot right-of-way diameter.

#### **Building Official, Mike Beard**

No comments

**ONCOR, Donna McGinnis** 

Century Link, Chris McGuire

Time Warner Cable/Spectrum, Shaun Whitehead

**ATMOS, Burton Jones** 



# PLANNING AND ZONING COMMISSION MEMORANDUM

#### CP20-03

#### **AGENDA ITEM VII-2**

FROM: THE OFFICE OF THE DIRECTOR OF PLANNING AND DEVELOPMENT

DATE: SEPTEMBER 30, 2020

DISCUSS AND CONSIDER A REQUEST BY REMCO PROPERITIES, LLC FOR CONCEPT PLAN APPROVAL ON PROPERTY DESCRIBED AS 6.917 ACRES OF LAND, MORE OR LESS, PART OF THE CULLENDAR KEELE SURVEY, ABSTRACT NO. 991, AND THE J. THOMLINSON SURVEY, ABSTRACT NO. 813, GENERALLY LOCATED WITHIN THE 700 BLOCK OF S. AMY LANE, HARKER HEIGHTS, BELL COUNTY, TEXAS.

#### **PROJECT DESCRIPTION:**

The applicant, Remco Properties, LLC, has submitted an application for concept plan approval for approximately 6.917 acres of land currently zoned R-2 (Two Family Dwelling District). The concept plan called Amy Lane Addition outlines a single-phase development to consist of twenty-one (21) duplex lots; a total of forty-two (42) units. The plan proposes a five (5') foot sidewalk on either side of the proposed public street to serve all residents within the development, and connect to the existing sidewalk on Amy Lane.

Per Harker Heights Code Section 154.37 Streets (3) Entrances to Subdivision; new subdivisions must have at least two access streets, and other regulations for new subdivisions include the following:

- Entrances shall be 42 feet wide with a 70-foot-right-of-way for a minimum distance of 100 feet from the intersection.
- A developer may request the approval of one access street if the access street has no connecting streets, terminates in a permanent cul-de-sac or provides access to not more than a total of 30 single-family dwelling lots or an equivalent housing unit density comprised of duplex or multi-family structures. In addition to the single point of access situation presented by streets that end in permanent cul-de-sac, a single point of access may be dictated by property configuration, safety or access management restrictions. In determining if a new subdivision may have one point of ingress/egress, consideration shall be given to:
  - o Traffic circulation and emergency vehicle access;
  - Traffic and pedestrian safety with due consideration given to school bus routes;
     and
  - Topography and visibility distances.

The Concept Plan, Amy Lane Addition, has proposed one (1) access point for vehicular ingress/egress to the subdivision. Therefore, the applicant has requested a waiver to vary from section 154.37 (A) (3) by requesting that the City allow a single access for the proposed development:

The applicant has increased the subdivision entrance by doubling from 100' to 200' of entrance and increasing the back of curb to back of curb from 42' to 48' within the 200' entrance (off Amy Lane). The applicant stated that the land boundary is constrained by adjacent development so that one access to a dedicated right-of-way is all that will comply with the City of Harker Heights access requirements. In addition, the applicant has obtained access to a neighboring property to the north to facilitate a second egress of the property for the purposes of emergency access easement to the adjoining property.

Staff has reviewed the submitted concept plan, and have made comments to easement locations, street lighting, entrances to the subdivision, connectivity, and other pertinent requirements to ensure that all developmental regulations stipulated in the City of Harker Heights Code of Ordinances will be adhered to.

#### **RECOMMENDATION:**

The comments provided by Staff have been addressed and the submitted concept plan meets the standards and ordinances of the City of Harker Heights if a waiver for the entrance is granted. Staff recommends approval of the request by Remco Properties, LLC for Concept Plan approval on property described as 6.917 acres of land, more or less, part of the Cullendar Keele Survey, Abstract No. 991, and the J. Thomlinson Survey, Abstract No. 813, generally located within the 700 block of S. Amy Lane, Harker Heights, Bell County, Texas, under the condition that a waiver is granted to allow the single access and second emergency access as depicted.

#### **ACTION BY THE PLANNING AND ZONING COMMISSION:**

- 1. Motion to approve/disapprove a request by Remco Properties, LLC for Concept Plan approval on property described as a 6.917 acres of land, more or less, part of the Cullendar Keele Survey, Abstract No. 991, and the J. Thomlinson Survey, Abstract No. 813, generally located within the 700 block of S. Amy Lane, Harker Heights, Bell County, Texas.
- 2. Any other action desired.

#### **ATTACHMENTS:**

- 1. Application
- 2. Waiver Request by Applicant
- 3. Concept Plan
- 4. Staff Comments (comments addressed 9/18/2020 & 09/25/20)
- 5. Location Map
- 6. Concept Plan Location Map
- 7. Harker Heights Code Section 154.37 Streets



City of Harker Heights

Planning & Development 305 Millers Crossing Harker Heights, TX 76548 Phone: (254) 953-5647

# **Concept Plan Application**

\*Requirements - MUST BE COMPLETED OF WILL NOT BE ACCEPTED\*

This application must be completed and returned to the Planning and Development Department of the City of Harker Heights, Texas along with the following:

- 1. Pre-Application Meeting Scheduled
- 2. Payment of \$50.00 to the City of Harker Heights

The Concept Plan is the initial project layout that provides an opportunity to review and evaluate the impact of a proposed development on the character of the surrounding area in which it is proposed to be located. The process takes into consideration the general form of the land before and after development, as well as the spatial relationship of the proposed structures, open space, landscape areas, parking, and general access and circulation patterns as they relate to the proposed development and the surrounding areas.

Property Information:		
Subdivision Name: Amy Lane Ac	ddition	Date Submitted: 09/02/2020
Site Address or General Location	n: S. Amy Lane, Harker Heights, Texa	as 76548
Zoning: R-2	<b>Acreage:</b> 6.917	Proposed # of Lots: 21
Owner Information/Authorization	on:	
Property Owner: Remco Propert	ties, LLC	
Address: 973 George Wilson Ro	ad, Belton, TX 76513	
Phone:		E-Mail:
S		
	e .	
Engineer/Surveyor: Mitchell & A	Non-sister Inc	
^		
Address: 102 N. College/P.O. Bo		
Phone: 254-634-5541		E-Mail: jkriegel@mitchellinc.net
THECK ONE OF THE FOLLOWING:		
I will represent the application my	selt.	oject representative) to act in the capacity as my agent for submittal,
processing, representation, and/or	r presentation of this development appli	ication.
Council Meetings at which	their plan or plat is on the agenda for di	resent at all Planning and Zoning Commission Meetings and City iscussion or action. Failure of the developer or their authorized be deemed a withdrawal of the plat or plan.
OWNER SIGNATURE:	Mut	
SWORN AND SUBSCRIBED BEFORE ME TO	)	JST 20 20.  JESSICA M KRIEGEL Notary ID #129598684 My Commission Expires
NOTARY PUBLIC IN AND FO	1. //	October 17, 2021  SION EXPIRES: 10   17   2
Date Submitted:	STAFF ONLY DO NO	OT FILL OUT BELOW Receipt #: 01612156
Dage	Pre-Application	ion Meeting Case #: (P10-02

# Mitchell & Associates, Inc.

### Engineering & Surveying

September 2nd, 2020

Joseph Molis
Director of Planning & Development
City of Harker Heights
305 Miller's Crossing
Harker Heights, TX 76548

RE: Amy Lane Addition – Subdivision Ordinance Variance Request - Street Entrances - Section 154.37 (A) (3)

Mr. Molis,

Thank you for hosting the pre-development meeting on Thursday, August 27, 2020. On behalf of our client, Remco Properties, LLC, we are submitting the concept plan for Amy Lane Addition with a request for a variance to section 154.37(A) (3) of the subdivision ordinance which states, "New subdivisions must have at least two access streets". We are requesting the City allow a single access for this proposed development. The Amy Lane Addition development plan is in compliance with the currently adopted Fire Code. The Fire Code defines health and safety requirements for the City of Harker Heights. Additionally, the land boundary is constrained by adjacent development so that one access to a dedicated right of way is all that will comply with the City of Harker Heights access requirements. We respectfully request that the "new subdivision may have one point of ingress/egress", with consideration of the below listed items:

154.37 (A) (3) (a) Traffic circulation and emergency vehicle access.

Traffic circulation and emergency vehicular access will be enhanced to a higher level over the City standard by increasing the length of the entrance right of way width by two times the requirement. The right of way entrance length will be increased from 100 feet to 200 feet. Also the pavement width of entrance will be increased over the City standard of 42 feet to 48 feet within the 200 feet entrance area. This will provide ample area for emergency vehicle and school bus access.

154.37 (A) (3) (b) Traffic and pedestrian safety with due consideration given to school bus routes.

School bus routing and pedestrian safety is increased due to the additional width of the entrance. Also, sidewalks will be constructed on both sides of the roadway within the development.

# Mitchell & Associates, Inc.

## Engineering & Surveying

154.37 (A) (3) (c) Topography and visibility distances.

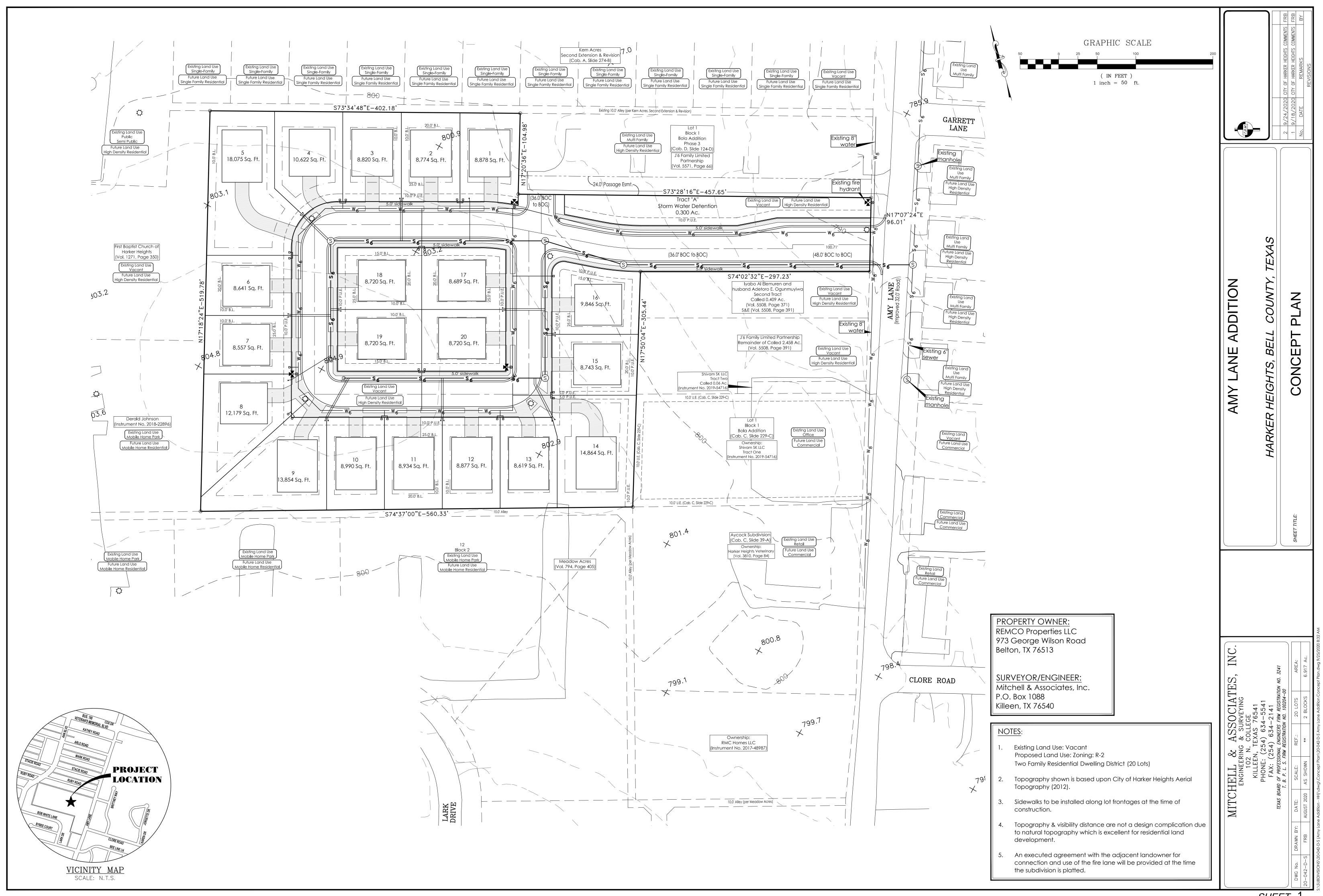
Topography & visibility distance are not a design constraint due to natural topography which is excellent for residential land development.

Respectfully submitted,

Robert E. Mitchell, P.E., P.L.S.

President

Mitchell & Associates, Inc.



# **AMY LANE ADDITION**

#### CP20-03 Amy Lane Addition

Plat Distributed to HH Staff: September 02, 2020

Response Comments: September 18, 2020

Comments Returned to Mitchell & Associates: September 15, 2020

#### **Planning & Development**

1. JM - Please consider increasing the off-street parking availability to reduce parking along the internal streets.

Current plan allows for four cars per lot to have off street parking. Additional off street parking may be available.

2. JM - Please consider obtaining an access easement from an adjacent property, even if it is to remain gated except for emergency use.

This Concept plan is submitted with an emergency access easement on the adjoining property to the north.

- 3. Please revise Future Land Use to call out "High Density Residential" Future Land Use has been revised.
- 4. Please revise Plan Note #1 to replace Proposed Land Use with: "Zoning: R-2 (Two Family Dwelling District).

Plan Note #1 has been revised.

#### **Public Works**

 KR - I have no comments for this concept plan review. However, I defer the one point of access to Mark for consideration/comment.

Noted.

- MH The proposed Concept Plan has one entrance to the subdivision. The Harker
   Heights subdivision regulations require two entrances for new subdivisions. A single
   entrance to a new subdivision is allowed with no more than 30 single family dwelling
   units or no more than 15 duplex dwelling units.
- (3) Entrances to subdivisions. In no case shall platted lots have their sole access through an adjacent jurisdiction. As a rule, new subdivisions must have at least two access streets. Entrances shall be 42 feet wide with a 70-foot right-of-way for a minimum distance of 100 feet from the intersection. A developer may request the approval of one access street if the access street has no connecting streets, terminates in a permanent cul-de-sac or provides access to not more than a total of 30 single-family dwelling lots or an equivalent housing unit density comprised of duplex or multi-family

structures. In addition to the single point of access situation presented by streets that end in permanent cul-de-sac, a single point of access may be dictated by property configuration, safety, or access management restrictions. In determining if a new subdivision may have one point of ingress/egress, consideration shall be given to:

- (a) Traffic circulation and emergency vehicle access;
- (b) Traffic and pedestrian safety with due consideration given to school bus routes; and
- (c) Topography and visibility distances.

This Concept plan is submitted with an emergency access easement on the adjoining property to the north.

#### Consulting Engineer, Otto Wiederhold

#### Fire Marshal, Brad Alley

No Comment

#### **Building Official, Mike Beard**

No comments

#### **ONCOR, Donna McGinnis**

• Oncor has facilities in the area to serve this new addition. Looking at Google Maps, and the size of the "houses" shown on your concept plan, I would assume these are going to be quadplex or something on that order.

The zoning in place for this property is R-2 (Two Family Residential Dwelling District). Two Family Dwellings will be constructed.

#### Century Link, Chris McGuire

Need to have a utility easement that extends out to AMY Ln. The lots have 10' in front of
each lot but now way to get to the easement.

A public utility easement has been added to the back of lots 14-17 connecting with the existing easements as shown on the plat for Bola Addition. If all of the surface area of Tract A is not needed for Storm Water Detention a utility easement may be placed within Tract A.

<u>Time Warner Cable/Spectrum, Shaun Whitehead</u>

<u>ATMOS, Burton Jones</u>

# **AMY LANE ADDITION**

#### CP20-03 Amy Lane Addition

Plat Distributed to HH Staff: September 21, 2020 Comments Returned to Mitchell & Associates: September 23, 2020 Comments Response: September 25, 2020

#### Planning & Development

Please show streetlights, and space them for better coverage within this subdivision.
 Street lights have been shown.

#### **Public Works**

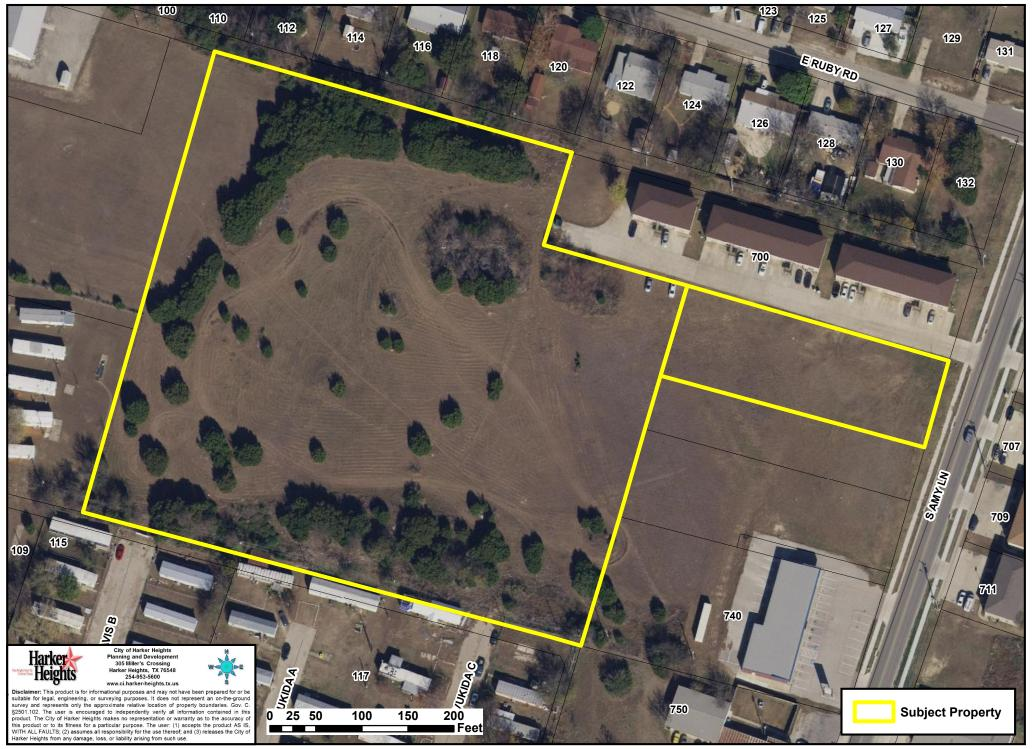
- Applicant is advised that an executed agreement with the adjacent landowner for connection and
  use of the fire lane will be required at the time the subdivision is platted. The applicant's request for
  a variance for the number of street connections will be considered during the plat application
  process and with receipt of the agreement requested above. Applicant shall add a note to the
  concept plan accordingly that addresses this item.
  - A note has been added to the plat regarding agreement with adjacent landowner.
- New Advisory Comment Based on the applicant's revised street design, the applicant shall be aware that the proposed manhole near Lot 16, Block 1 shall not be within the proposed sidewalk surface.
   Noted.

#### ONCOR, Donna McGinnis

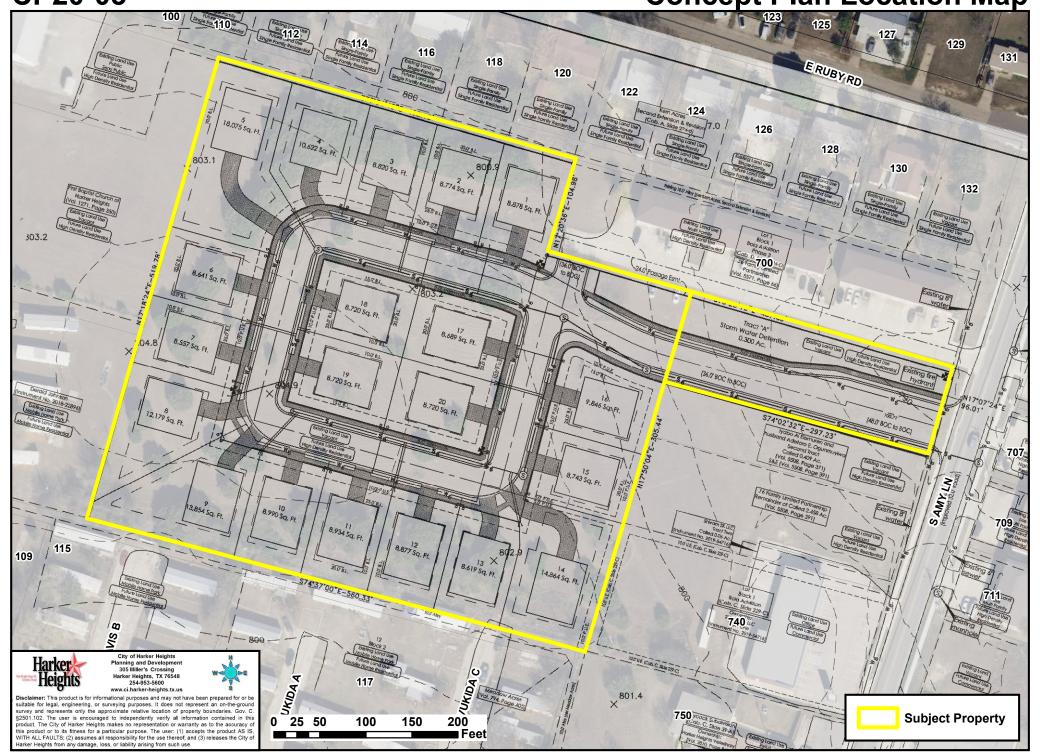
#### Century Link, Chris McGuire

Need utility easement along tract A to get into the development.
 A utility easement has been added along Tract A.

CP20-03 Location



CP20-03 Concept Plan Location Map



#### § 154.37 STREETS.

- (A) Street layout.
- (1) Thoroughfare plan. Proposed streets must be in conformance with the city thoroughfare plan. All arterial and collector street locations, alignments, right-of-way widths, pavement widths and cross-sections shall be in accordance with the adopted plans and standards. Streets that are not on the thoroughfare plan and are proposed to collect traffic from residential streets shall be designed and constructed as collectors.
- (2) Consistency with existing streets. The arrangement, character, extent, width, grade and location of each proposed street shall be consistent with streets in the immediate area. However, new streets must meet the minimum current standards. Consideration shall be made for topographical conditions, public safety, convenience and the proposed use of land to be served by such streets.
- (3) Entrances to subdivisions. In no case shall platted lots have their sole access through an adjacent jurisdiction. As a rule, new subdivisions must have at least two access streets. Entrances shall be 42 feet wide with a 70-foot right-of-way for a minimum distance of 100 feet from the intersection. A developer may request the approval of one access street if the access street has no connecting streets, terminates in a permanent cul-de-sac or provides access to not more than a total of 30 single-family dwelling lots or an equivalent housing unit density comprised of duplex or multi-family structures. In addition to the single point of access situation presented by streets that end in permanent cul-de-sac, a single point of access may be dictated by property configuration, safety or access management restrictions. In determining if a new subdivision may have one point of ingress/egress, consideration shall be given to:
  - (a) Traffic circulation and emergency vehicle access;
  - (b) Traffic and pedestrian safety with due consideration given to school bus routes; and
  - (c) Topography and visibility distances.
- (4) Residential streets. Internal local streets shall be laid out so as to discourage then-use by through traffic when possible.
- (5) Secondary access streets. Where a subdivision has frontage on an arterial street, the city may require a secondary access street to facilitate the sharing of curb cuts and/or to separate access to lots from through traffic.
- (6) *Projection of streets*. Where adjoining areas are not subdivided, the developer shall design and construct abutting short stub-outs or temporary turnarounds for the projection of streets at proper block intervals into such unsubdivided areas.
- (7) Inadequate or substandard streets. Inadequate or substandard existing streets and other infrastructure shall be upgraded to city standards by the developer, including dedication of an additional right-of-way if necessary. If development is on one side of such a street, the developer shall dedicate an additional right-of-way if necessary, upgrade the street pavement and associated infrastructure on the side that is being platted. Sidewalks shall be constructed or upgraded (if needed) to city standards by the builder/owner prior to the issuance of a certificate of occupancy.
  - (B) Street design standards.
    - (1) Street design. Street design shall be in accordance with the city's standards and specifications.
- (2) Curbs and gutters. The developer shall install curbs and gutters on all new streets except as provided in §154.45, unless required in special situations determined by the city.
  - (3) Curb cuts. Restrictions to location, design, size and/or number of curb cuts are as required in the Zoning Code.
- (4) *Pavement standards*. Streets shall be paved in accordance with city standards. The city may require increased right-of-way or pavement widths if traffic impacts of the proposed development or conditions in the area merit such changes.
- (C) Street classification. All streets within the city shall be located and constructed as shown on the thoroughfare plan and, where not otherwise shown thereon, shall be designed as follows.
- (1) Residential streets. Residential streets shall be 36 feet in width back-of-curb to back-of-curb with a minimum 60 feet of right-of-way. These are streets that serve individual residential lots. They carry low traffic volumes. Where entrances to subdivisions are not part of a collector street, they shall be 42 feet wide with 70 feet of right-of-way for a distance of 100 feet from the intersection.
- (2) *Minor collectors*. Minor collectors shall be 42 feet wide, with a minimum of 70 feet of right-of-way. These are streets generally located within subdivisions or between subdivisions to collect traffic from minor (residential) streets and to channel this traffic to the major collectors. Residential lots may front on these streets.
- (3) Major collectors. Major collectors shall be 48 feet wide with a minimum of 80 feet of right-of-way. These streets are generally located along borders of neighborhoods and within commercial areas to collect traffic from residential areas and to channel this traffic to the arterial system. These are limited access roads on which no residential lots may front (i.e., no driveways shall be allowed) unless there is no other reasonable and safe access to the lot.
- (4) Arterials. Arterials shall be between 60 and 80 feet wide, depending on the needs and the design as determined by the city. The right-of-way shall be between 90 and 120 feet, depending on the design requirements as determined by the city. These are high volume streets with five or more lanes. These are limited access roads on which no residential lots may

- (D) Miscellaneous street requirements.
- (1) *Property abutting arterials.* Where a subdivision abuts or contains an existing or proposed arterial, the Planning and Zoning Commission may require access streets, reverse frontage with a screening buffer containing a non-access easement along the rear property line, deep lots with rear service alleys or other such treatment as may be necessary for adequate protection of residential properties and to afford separation of through and local traffic.
- (2) Property abutting railroads. Where a subdivision abuts or contains a railroad right-of-way or limited access highway right-of-way, the Planning and Zoning Commission may require a street approximately parallel to and on the side of such right-of-way.
- (3) Reserve strips. Reserve strips controlling access to streets shall be prohibited except where their control is dedicated to the city, under conditions approved by the Planning and Zoning Commission.
  - (4) Street jogs. Street jogs with centerline off-sets of less than 125 feet shall be avoided.
- (5) Street intersections. Streets shall be laid out so as to intersect at right angles, or as nearly as possible to 90 degrees. Six foot concrete valley gutters are required at street intersections where cross drainage will occur.
- (6) Non-cul-de-sac designed dead-end streets. Dead-end streets shall be prohibited except for short stub-outs for future roadway extensions. Short stub-out streets may require special terminus treatments for drainage concerns and street integrity. Temporary turnarounds are required if they exceed 150 feet in length.
- (7) Cul-des-sac design. For subdivisions with lots of less than one acre, cul-de-sac streets shall not exceed 800 feet in length (as measured from the right-of-way line of the intersecting roadway to the center of the turnaround). For single-family subdivisions with lots greater than one acre, the length may not exceed 1,200 feet. All cul-de-sacs shall be provided at the closed end with a turnaround having a minimum radius of 38 feet back of curb to back of curb with a 50 foot right-of-way required.
- (8) *Street names*. No street names shall be used which will duplicate or be confused with names of existing streets. Street extensions shall use the existing street names. Street names shall be subject to the approval of the Planning and Zoning Commission.
- (9) Street signs. The city, at the developer's expense, shall install all street signs. The developer shall be charged for the cost of materials only.
  - (E) Alleys.
    - (1) Alleys shall generally be parallel to the street.
- (2) Alley intersections and sharp changes in alignment shall be avoided. Where two alleys intersect, or where an alley turns, additional width may be required to allow for the turning of vehicles or guying of utility poles.
  - (3) Easements may be required on either side of the alley or alleys for utility placement.
  - (4) The width of an alley shall not be less than 20 feet.
- (5) Dead-end alleys shall be avoided where possible, but if unavoidable, shall be provided with adequate turn-around facilities at the terminus, as determined by the Planning and Zoning Commission.
  - (6) Alleys shall paved in the same manner as streets.
  - (F) Construction standards.
- (1) Design. Pavement section design shall be accomplished by a professional engineer and shall be based upon a geo-technical analysis performed by a qualified geo-technical professional. All construction shall conform to Appendix A, Tables I through IV and the following adopted regulations where applicable: § 50.02, Chapter 50 of this Code of Ordinances, adoption of "Standard Specifications for Public Works Construction".
- (2) Street surfaces. All street wearing surfaces shall consist of concrete or hot mixed asphaltic concrete (HMAC) laid over a base course of crushed stone which has been designed, and compacted in accordance with city standards and requirements.
- (3) Curb and gutter. All curb and gutter, integral curbs, valley gutters, driveway approaches, drainage structures and the like shall be constructed of Class "A" (3,600 PSI) Portland Cement Concrete per city standards.

(Ord. 2010-08, passed 3-9-10)